# TRACT NO. 38913

(FOR CONDOMINIUM PURPOSES)

BEING A SUBDIVISION OF PORTIONS OF LOT 27 AND 28 OF BLOCK 26 OF VILLAGE OF ARLINGTON, AS SHOWN BY MAP FILED IN BOOK 1 OF MAPS, AT PAGE 62, RECORDS OF SAN BERNARDINO COUNTY, IN THE CITY OF RIVERSIDE, COUNTY OF RIVERSIDE, STATE OF CALIFORNIA, LYING WITHIN SECTIONS 7 AND 18, TOWNSHIP 3 SOUTH, RANGE 5 WEST, S.B.M.

ENGINEERS RIVERSIDE. CA

**JUNE 2024** 

## RECORDER'S STATEMENT

FILED THIS DAY OF, 202_ ATM
IN BOOKOF MAPS, AT PAGES,
AT THE REQUEST OF THE CITY CLERK OF THE CITY OF
RIVERSIDE.
NO
FEE
PETER ALDANA, ASSESSOR—COUNTY CLERK—RECORDER
DV

SUBDIVISION GUARANTEE: FIRST AMERICAN TITLE COMPANY

#### OWNER'S STATEMENT

WE HEREBY STATE WE ARE THE OWNERS OF, OR HAVE SOME RIGHT, TITLE, OR INTEREST IN THE LAND INCLUDED WITHIN THE SUBDIVISION AS SHOWN ON THE ANNEXED MAP; WE ARE THE ONLY PERSONS WHOSE CONSENT IS NECESSARY TO PASS CLEAR TITLE TO SAID LAND, AND WE CONSENT TO THE PREPARATION AND RECORDATION OF THIS SUBDIVISION MAP AS SHOWN WITHIN THE DISTINCTIVE BORDER LINE.

WE HEREBY DEDICATE TO PUBLIC USE FOR PUBLIC STREET AND PUBLIC UTILITY PURPOSES, LOT "A".

WE HEREBY DEDICATE TO PUBLIC USE FOR PUBLIC UTILITY PURPOSES AND OTHER PUBLIC SERVICES LOTS "B" THROUGH "P", INCLUSIVE.

WE HEREBY DEDICATE TO THE CITY OF RIVERSIDE AS AN EASEMENT FOR THE CONSTRUCTION AND MAINTENANCE OF ELECTRIC ENERGY DISTRIBUTION AND TELECOMMUNICATION FACILITIES THE EASEMENTS DESIGNATED AS "BLANKET PUBLIC UTILITY EASEMENT", EXCLUDING ANY BUILDING SITES.

WE HEREBY RESERVE TO OURSELVES, OUR SUCCESSORS, ASSIGNS, AND LOT OWNERS, A PRIVATE EASEMENT FOR THE CONSTRUCTION, MAINTENANCE OF SANITARY SEWER FACILITIES, LOTS "B" THROUGH "P", INCLUSIVE, AND THE EASEMENTS ARE DESIGNATED AS "PRIVATE SEWER EASEMENT".

WE HEREBY RESERVE TO OURSELVES, OUR SUCCESSORS, ASSIGNS, AND LOT OWNERS, A PRIVATE EASEMENT FOR THE CONSTRUCTION, MAINTENANCE OF WATER FACILITIES, LOTS "B" THROUGH "P", INCLUSIVE, AND THE EASEMENTS ARE DESIGNATED AS "PRIVATE WATER EASEMENT".

WE HEREBY DEDICATE TO THE CITY OF RIVERSIDE AS EASEMENTS FOR EMERGENCY ACCESS, TOGETHER WITH THE RIGHT OF INGRESS AND EGRESS TO PERFORM SERVICES RELATED TO TRASH REMOVAL, PUBLIC UTILITIES, INCLUDING BUT NOT LIMITED TO ELECTRICAL, WATER, CABLE TELEVISION AND COMMUNICATION SYSTEMS, LOTS "B" THROUGH "P", INCLUSIVE, THE EASEMENTS ARE DESIGNATED AS "SANITATION SERVICES EASEMENT".

WE HEREBY RESERVE TO OURSELVES, OUR SUCCESSORS, ASSIGNS, AND LOT OWNERS, LOTS "B" THROUGH "P", INCLUSIVE, INDICATED AS "PRIVATE STREET". SAID PRIVATE STREET ARE FOR THE SOLE BENEFIT OF OURSELVES, OUR SUCCESSORS, ASSIGNS, LOT OWNERS, AND INVITEES, WITHIN THIS TRACT MAP.

WE HEREBY REQUEST THAT THE FOLLOWING EASEMENT, WHICH IS NOT SHOWN ON THE ATTACHED MAP, BE ABANDONED IN CONFORMANCE WITH SECTION 66434(g) OF THE SUBDIVISION MAP ACT:

1. THAT CERTAIN TEMPORARY EASEMENT IN FAVOR OF THE CITY OF RIVERSIDE FOR THE PURPOSE OF WIDENING AND IMPROVING VAN BUREN BOULEVARD AND THE BRIDGE STRUCTURE AT THE INTERCHANGE WITH STATE ROUTE 91. RECORDED ON MARCH 19, 2013, AS INSTRUMENT NO. 2013-132787 AND AUGUST 29, 2013, AS INSTRUMENT NO. 2013-0425957, BOTH OF OFFICIAL RECORDS OF RIVERSIDE COUNTY, CALIFORNIA.

CENTURY COMMUNITIES OF CALIFORNIA, LLC, A DELAWARE LIMITED LIABILITY COMPANY
BY:

#### NOTARY ACKNOWLEDGMENT

OF WHICH THE PERSON(S) ACTED, EXECUTED THE INSTRUMENT.

	A NOTARY PUBLIC OR OTHE IDENTITY OF THE INDIVIDUAL ATTACHED, AND NOT THE T	WHO SIGNED THE DOCU	MENT TO WHICH	THIS CERTIFICATE IS
S	STATE OF CALIFORNIA		\ cc	

\_\_ BEFORE ME,\_\_\_\_ \_, A NOTARY PUBLIC, PERSONALLY APPEARED\_ THE BASIS OF SATISFACTORY EVIDENCE TO BE THE PERSON(S) WHOSE NAME(S) IS/ARE SUBSCRIBED TO THE WITHIN INSTRUMENT AND ACKNOWLEDGED TO ME THAT HE/SHE/THEY EXECUTED THE SAME IN HIS/HER/THEIR AUTHORIZED CAPACITY(IES), AND THAT BY HIS/HER/THEIR SIGNATURE(S) ON THE INSTRUMENT THE PERSON(S), OR THE ENTITY UPON BEHALF

IAT THE FOREGOING PARAGRAPH IS

I CERTIFY UNDER PENALTY OF PERJURY TRUE AND CORRECT.	' UNDER	THE	LAWS	OF	THE	STATE	OF	CALIFORNIA	TH
WITNESS MY HAND									
PRINT NAME									
SIGNATURE									
NOTARY PUBLIC, STATE OF CA COMMISS									
MY COMMISSION EXPIRES:									
COUNTY OF PRINCIPAL PLACE OF BUSIN									

## PUBLIC UTILITIES CERTIFICATE

I HEREBY CERTIFY, THE SUBDIVIDER NAMED ON THIS MAP HAS DEPOSITED WITH THE CITY OF RIVERSIDE PUBLIC UTILITIES DEPARTMENT SUFFICIENT FUNDS OR MADE THE REQUIRED ARRANGEMENTS AND PROVISIONS FOR THE INSTALLATION OF WATER AND ELECTRIC FACILITIES NECESSARY TO PROVIDE SERVICE TO ALL LOTS AS SHOWN ON THIS MAP; AND ALL PUBLIC UTILITY EASEMENTS SHOWN ARE SUFFICIENT FOR ALL REQUIREMENTS OF THE WATER AND ELECTRIC DIVISIONS OF THE PUBLIC UTILITIES DEPARTMENT OF THE CITY OF RIVERSIDE.

DATE:		DAVID A. GARCIA, PUBLIC UTILITIES	GENERAL	MANAGER	
		BY:			, DEPUTY
IITII ITIES	EASEMENIT	STATEME	NIT		

## UIILIIIES EASEMENI SIAIEMENI

THE CITY OF RIVERSIDE BEING THE RECORD OWNERS OF THE FOLLOWING DESCRIBED EASEMENTS HEREBY CONSENTS TO THE MAKING AND FILING OF THE ANNEXED MAP.

CITY OF RIVERSIDE, SUCCESSOR IN INTEREST TO RIVERSIDE WATER COMPANY AND THE RIVERSIDE CANAL COMPANY, HOLDER OF AN EASEMENT FOR WATER DITCHES, PIPES, OR FLUMES THAT MAY BE REQUIRED FOR THE IRRIGATION AND INCIDENTAL PURPOSES, RECORDED APRIL 26, 1882 IN BOOK 28, PAGE 635, AND AUGUST 14, 1885 IN BOOK 42, PAGE 294, AND IN BOOK 42, PAGE 296, ALL OF DEEDS, RECORDS OF SAN BERNARDINO COUNTY, CALIFORNIA.

PUBLIC UTILITIES GENERAL MANAGER							
	BY:	, DEPUTY					
TAX COLLECTOR'S CL	ERTIFICATE						
I HEREBY CERTIFY THAT ACCORDING TO THE PROPERTY SHOWN ON THE WITHIN MAP FOR COLLECTED AS TAXES, EXCEPT TAXES OR SF WHICH ARE ESTIMATED TO BE \$	UNPAID STATE, COUNTY, MUNICIPAL, O PECIAL ASSESSMENTS COLLECTED AS TA	R LOCAL TAXES OR SPECIAL ASSESSMENTS					
DATE:	MATTHEW JENNINGS COUNTY TAX COLLECTOR						
	BY:	, DEPUTY					
TAX BOND CERTIFICA		DEEN EVECUTED AND FILED WITH THE DOADS					

REQUIRED BY THE HEALTH AND SAFETY CODE OF THE STATE OF CALIFORNIA, SECTION 17953.

DAVID A. GARCIA,

I HEREBY CERTIFY THAT A BOND IN THE SUM OF \$ \_\_\_\_\_\_ HAS BEEN EXECUTED AND FILED WITH THE BOARD OF SUPERVISORS OF THE COUNTY OF RIVERSIDE, CALIFORNIA, CONDITIONED UPON THE PAYMENT OF ALL TAXES, STATE, COUNTY, MUNICIPAL, OR LOCAL, AND ALL SPECIAL ASSESSMENTS COLLECTED AS TAXES, WHICH AT THE TIME OF FILING OF THIS MAP WITH THE COUNTY RECORDER ARE A LIEN AGAINST SAID PROPERTY BUT NOT YET PAYABLE, AND SAID BOND HAS BEEN DULY APPROVED BY SAID BOARD OF SUPERVISORS.

DAIL:	

DATE: \_\_\_\_\_

CASH OR SURETY TAX BOND MATTHEW JENNINGS COUNTY TAX COLLECTOR

# SOILS REPORT

BY: \_\_\_\_\_, DEPUTY

A PRELIMINARY SOILS REPORT WAS PREPARED FOR THIS SUBDIVISION BY GEOTEK, INC. ON JANUARY 23, 2024 AS

## EDY P. ADKISON L.S. 5390

DATE:

EXPIRATION DATE: 9-30-26

SURVEYOR'S STATEMENT

CITY SURVEYOR'S STATEMENT I HEREBY STATE, I HAVE EXAMINED THIS MAP, AND I AM SATISFIED THE MAP IS TECHNICALLY CORRECT, AND ALL MONUMENTS HAVE BEEN SET OR A CASH DEPOSIT SUFFICIENT TO COVER THEIR PLACEMENT HAS BEEN DEPOSITED WITH THE CITY OF

THIS MAP WAS PREPARED BY ME OR UNDER MY DIRECTION AND IS BASED UPON A FIELD SURVEY IN CONFORMANCE WITH THE REQUIREMENTS OF THE SUBDIVISION MAP ACT AND LOCAL ORDINANCE AT THE REQUEST OF WARMINGTON RESIDENTIAL ON

OCTOBER 27, 2023. I HEREBY STATE ALL THE MONUMENTS ARE OF THE CHARACTER AND OCCUPY THE POSITIONS INDICATED OR THEY WILL BE SET IN THOSE POSITIONS INDICATED OR THEY WILL BE SET IN THOSE POSITIONS BEFORE OCTOBER 27, 2026, AND THE MONUMENTS ARE, OR WILL BE, SUFFICIENT TO ENABLE THE SURVEY TO BE RETRACED, AND THIS FINAL MAP SUBSTANTIALLY CONFORMS TO THE CONDITIONALLY APPROVED TENTATIVE MAP. THE SURVEY IS TRUE AND COMPLETE AS SHOWN.

RIVERSIDE.	
DATE:	DOUGLAS B. WEBBER L.S. 9477, EXP. 12/31/24 CITY SURVEYOR
	BY:

LS 5390

EXP. 9-30-26

#### CITY ENGINEER'S STATEMENT

I HEREBY STATE, I HAVE EXAMINED THIS MAP, AND THE SUBDIVISION AS SHOWN HEREON IS SUBSTANTIALLY THE SAME AS IT APPEARS ON THE TENTATIVE MAP OF TRACT MAP NO. 38913 APPROVED BY THE CITY COUNCIL OF THE CITY OF RIVERSIDE ON JULY 18, 2024 AND ANY APPROVED ALTERATIONS THEREOF; ALL PROVISIONS OF THE SUBDIVISION MAP ACT (DIVISION 2 OF TITLE 7 OF THE CALIFORNIA GOVERNMENT CODE) AND TITLE 18 OF THE RIVERSIDE MUNICIPAL CODE APPLICABLE AT THE TIME OF THE APPROVAL OF THE TENTATIVE MAP HAVE BEEN COMPLIED WITH; THE EASEMENTS FOR SEWER AND DRAINAGE FACILITIES AS SHOWN ON THE MAP ARE APPROVED; THE PLANS FOR DRAINS, DRAINAGE WORKS, AND SEWERS SUFFICIENT TO MITIGATE FLOOD DAMAGE TO ALL LOTS IN THE SUBDIVISION ARE APPROVED; A COMPLETE SET OF PLANS COVERING ALL IMPROVEMENTS ARE FILED WITH THE PUBLIC WORKS DEPARTMENT AND THE SAME ARE CHECKED AND APPROVED; AND ALL IMPROVEMENTS ARE COMPLETED IN ACCORDANCE WITH THE APPROVED PLANS, OR THE SUBDIVIDER HAS ENTERED INTO AN AGREEMENT WITH THE

CITY OF F	RIVERSIDE COVERING	COMPLETION OF ALL	IMPRÓVEMENTS	AND SP	ECIFYING T	THE TIME	FOR (	COMPLETING	THE	SAME
DATE:			MUSTAFA R.C.E. 03/31/2025 NEER	83654		[8]	ED PR	OFESSIONAL T. MUSIZA		
		BY:				S ★ REG	Exp.	83654 03-31-25 CIVIL	EER ☆ ▼	
CITY	CLERK'S	CERTIFICA	\TE			·		OF CAL!		

RESOLVED: THIS MAP CONSISTING OF FIVE (5) SHEETS BE, AND THE SAME IS HEREBY ACCEPTED AS THE FINAL MAP OF TRACT MAP NO. 38913.

LOT "A" IS HEREBY ACCEPTED FOR PUBLIC STREET PURPOSES SUBJECT TO THE INSTALLATION OF IMPROVEMENTS TO THE SATISFACTION OF THE PUBLIC WORKS DIRECTOR OF THE CITY OF RIVERSIDE.

LOTS "B" THROUGH "P", INCLUSIVE ARE HEREBY ACCEPTED FOR PUBLIC UTILITY PURPOSES AND OTHER PUBLIC SERVICES.

THE EASEMENTS DESIGNATED AS "BLANKET PUBLIC UTILITY EASEMENTS" ARE HEREBY ACCEPTED AS EASEMENTS FOR THE CONSTRUCTION AND MAINTENANCE OF ELECTRIC ENERGY DISTRIBUTION AND TELECOMMUNICATION FACILITIES.

THE EASEMENTS DESIGNATED AS "SANITATION SERVICES EASEMENT" ARE HEREBY ACCEPTED AS EASEMENTS FOR EMERGENCY ACCESS, TOGETHER WITH THE RIGHT OF INGRESS AND EGRESS TO PERFORM SERVICES RELATED TO TRASH REMOVAL, PUBLIC UTILITIES, INCLUDING BUT NOT LIMITED TO ELECTRICAL, WATER, CABLE TELEVISION AND COMMUNICATION SYSTEMS.

THE EASEMENTS DESIGNATED AS "BLANKET PUBLIC UTILITY EASEMENT" ARE HEREBY ACCEPTED AS EASEMENTS FOR THE CONSTRUCTION AND MAINTENANCE OF ELECTRIC ENERGY DISTRIBUTION AND TELECOMMUNICATIONS FACILITIES.

THE FOLLOWING EASEMENT IS HEREBY ABANDONED IN CONFORMANCE WITH SECTION 66434(g) OF THE SUBDIVISION MAP ACT:

1. THAT CERTAIN TEMPORARY EASEMENT IN FAVOR OF THE CITY OF RIVERSIDE FOR THE PURPOSE OF WIDENING AND IMPROVING VAN BUREN BOULEVARD AND THE BRIDGE STRUCTURE AT THE INTERCHANGE WITH STATE ROUTE 91. RECORDED ON MARCH 19, 2013, AS INSTRUMENT NO. 2013-132787 AND AUGUST 29, 2013, AS INSTRUMENT NO. 2013-0425957, BOTH OF OFFICIAL RECORDS OF RIVERSIDE COUNTY, CALIFORNIA.

THE CITY CLERK IS HEREBY AUTHORIZED AND DIRECTED TO ATTEST SAID MAP BY SIGNING HER NAME THERETO AS CITY CLERK OF THE CITY OF RIVERSIDE, STATE OF CALIFORNIA.

I HEREBY CERTIFY THAT THE FOREGOING RESOLUTION WAS ACCEPTED BY THE MAYOR AND COUNCIL OF THE CITY OF RIVERSIDE THIS \_\_\_\_\_\_, 20\_\_\_\_,

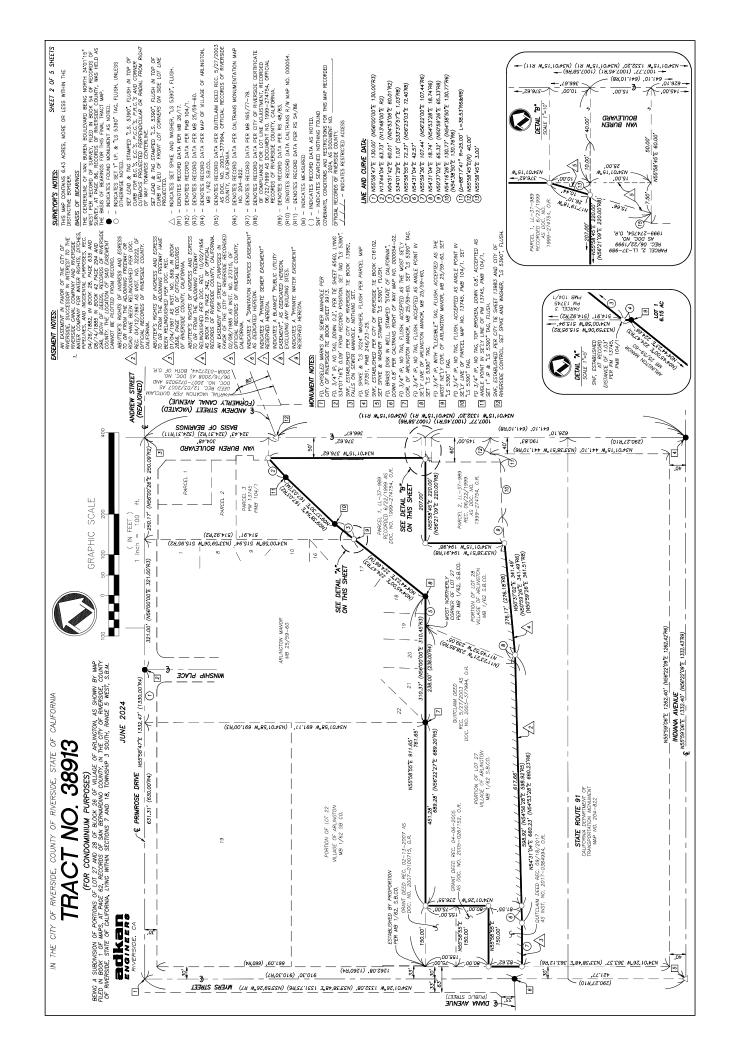
DONESIA GAUSE, CITY CLERK OF THE CITY OF RIVERSIDE, CALIFORNIA
BY:

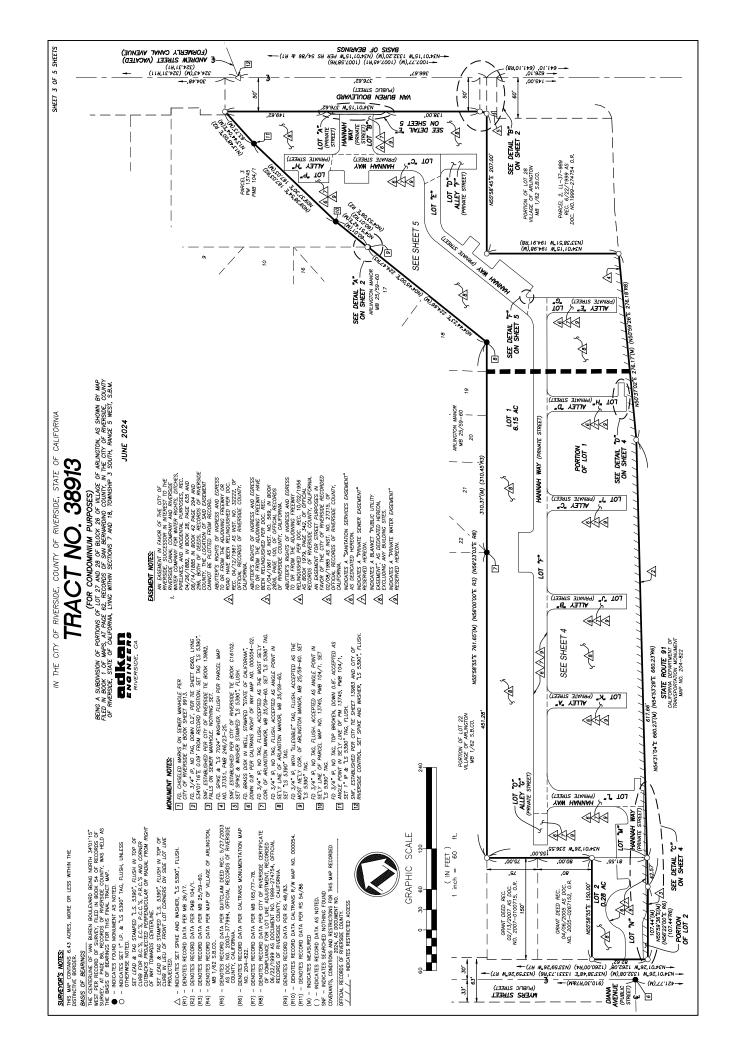
## CITY TREASURER'S CERTIFICATE

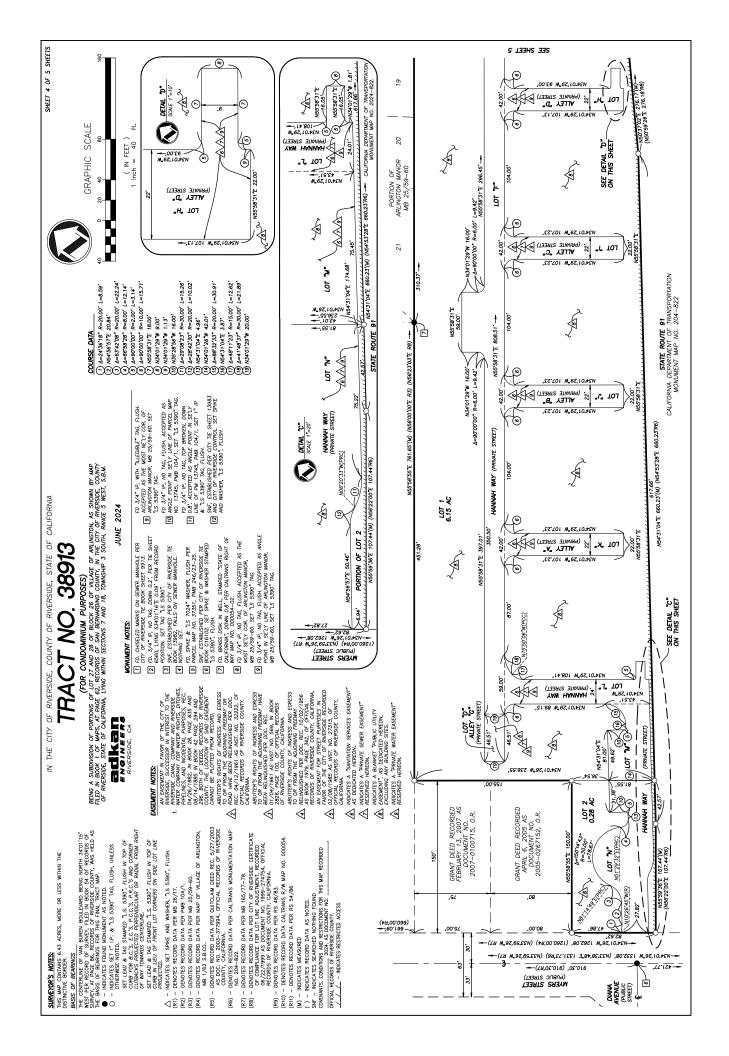
I HEREBY CERTIFY ACCORDING TO THE RECORDS OF THIS OFFICE, AS OF THIS DATE, THE REAL PROPERTY SHOWN ON THIS MAP IS NOT SUBJECT TO ANY SPECIAL ASSESSMENTS, BONDS, AND/OR LIENS WHICH HAVE NOT BEEN PAID IN FULL, EXCEPT FOR THOSE NOTED BELOW:

THIS CERTIFICATE DOES NOT	INCLUDE ANY SPECIAL	ASSESSMENTS,	THE BONDS OF WHICH	HAVE NOT BECOME	A LIEN UPON SAID
PROPERTY, OR ANY SPECIAL	ASSESSMENTS, BONDS	S, AND/OR LIENS	RELATED TO SPECIAL	DISTRICTS LOCATED I	WITHIN THE CITY
OF RIVERSIDE THAT ARE NOT	T ADMINISTERED BY TH	E CITÝ.			

ATE:	EDWARD ENRIQUEZ CHIEF FINANCIAL OFFICER / CITY TREASURER	
	BY:	







# TRACT NO. 38913

#### (FOR CONDOMINIUM PURPOSES) BEING A SUBDIVISION OF PORTIONS OF LOT 27 AND 28 OF BLOCK 26 OF VILLAGE OF ARLINGTON, AS SHOWN BY MAP FILED IN BOOK 1 OF MAPS, AT PAGE 62, RECORDS OF SAN BERNARDINO COUNTY, IN THE CITY OF RIVERSIDE, COUNTY OF RIVERSIDE, STATE OF CALIFORNIA, LYING WITHIN SECTIONS 7 AND 18, TOWNSHIP 3 SOUTH, RANGE 5 WEST, S.B.M. **JUNE 2024** COURSE DATA ENGINEERS RIVERSIDE, CA **EASEMENT NOTES:** (1) $\Delta$ =90°00'00" R=2.00' L=3.14' (2) Δ=90°00'00" R=10.00' L=15.71' AN EASEMENT IN FAVOR OF THE CITY OF SURVEYOR'S NOTES: RIVERSIDE, SUCCESSOR IN INTEREST TO THE ( 3 ) N34°01'29"W 18.75' RIVERSIDE CANAL COMPANY AND RIVERSIDE THIS MAP CONTAINS 6.43 ACRES, MORE OR LESS WITHIN THE (4) N55°58'31"E 16.00' WATER COMPANY FOR WATER RIGHTS, DITCHES, DISTINCTIVE BORDER. PIPELINES, AND INCIDENTAL PURPOSES, REC. (5) N55°58'31"E 17.00' BASIS OF BEARINGS 04/26/1882, IN BOOK 28, PAGE 635 AND (6) N85°16'18"W 16.00' 08/14/1885 IN BOOK 42 PAGE 294 AND THE CENTERLINE OF VAN BUREN BOULEVARD BEING NORTH 34°01'15" 296, BOTH OF DEEDS, RECORDS OF RIVERSIDE WEST PER RECORD OF SURVEY, FILED IN BOOK 54 OF RECORDS OF $(7) \Delta = 100^{\circ}32'01" R = 2.00' L = 3.51'$ SURVEY, AT PAGE 86, RECORDS OF RIVERSIDE COUNTY, WAS HELD AS COUNTY. THE LOCATION OF SAID EASEMENT $(8) \Delta = 28^{\circ}13'10" R = 10.00' L = 4.93'$ CANNOT BE PLOTTED FROM RECORD. THE BASIS OF BEARINGS FOR THIS FINAL TRACT MAP. (9) N55\*58'31"E 22.00' ABUTTER'S RIGHTS OF INGRESS AND EGRESS INDICATES FOUND MONUMENT AS NOTED. TO OR FROM THE ADJOINING FREEWAY OR (10) N64°45'18"E 25.63' - INDICATES SET 1" I.P. & "LS 5390" TAG, FLUSH, UNLESS ROAD HAVE BEEN RELINQUISHED PER DOC. OTHERWISE NOTED. (11) N85°16'18"W 15.87' REC. 04/12/1961 AS INST. NO. 32222, OF SET LEAD & TAG STAMPED "L.S. 5390", FLUSH IN TOP OF OFFICIAL RECORDS OF RIVERSIDE COUNTY. (12) N66°01'11"E 24.37' CURB FOR B.C.'S, E.C.'S, P.C.C.'S, P.R.C.'S AND CORNER CUTBACKS PROJECTED PERPENDICULAR OR RADIAL FROM RIGHT CALIFORNIA. ABUTTER'S RIGHTS OF INGRESS AND EGRESS OF WAY TOWARDS CENTERLINE. TO OR FROM THE ADJOINING FREEWAY HAVE SET LEAD & TAG STAMPED "L.S. 5390", FLUSH IN TOP OF BEEN RELINQUISHED PER DOC. REC. CURB IN LIEU OF FRONT LOT CORNERS ON SIDE LOT LINE 01/04/1961 AS INST. NO. 569, IN BOOK PROJECTED. 2826, PAGE 100, OF OFFICIAL RECORDS OF RIVERSIDE COUNTY, CALIFORNIA. ABUTTER'S RIGHTS OF INGRESS AND EGRESS (R1) - DENOTES RECORD DATA PER MB 26/17. TO OR FROM THE ADJOINING FREEWAY (R2) - DENOTES RECORD DATA PER PMB 104/1. RELINQUISHED PER DOC. REC. 10/02/1956 (R3) - DENOTES RECORD DATA PER MB 25/59-60. AS BOOK 1979, PAGE 342, OF ÓFFICIAL RECORDS OF RIVERSIDE COUNTY, CALIFORNIA. (R4) - DENOTES RECORD DATA PER MAP OF VILLAGE OF ARLINGTON, AN EASEMENT FOR STREET PURPOSES IN MB 1/62 S.B.CO.. FAVOR OF THE CITY OF RIVERSIDE RECORDED - DENOTES RECORD DATA PER QUITCLAIM DEED REC. 5/27/2003 <u>/5</u>\ 02/08/1985 AS INST. NO. 27315, OF AS DOC. NO. 2003-377994, OFFICIAL RECORDS OF RIVERSIDE OFFICIAL RECORDS OF RIVERSIDE COUNTY, COUNTY, CALIFORNIA. CALIFORNIA. (R6) - DENOTES RECORD DATA PER CALTRANS MONUMENTATION MAP Δ=17°27'13" ς INDICATES A "SANITATION SERVICES EASEMENT" NO. 204-822. AS DEDICATED HEREON. R=20.00'(R7) - DENOTES RECORD DATA PER MB 165/77-78. $L=6.09^{\circ}$ INDICATES A "PRIVATE SEWER EASEMENT" 7 RESERVED HEREON. (R8) - DENOTES RECORD DATA PER CITY OF RIVERSIDE CERTIFICATE N55\*58'31"E OF COMPLIANCE FOR LOT LINE ADJUSTMENT, RECORDED INDICATES A BLANKET "PUBLIC UTILITY 06/22/1999 AS DOCUMENT NO. 1999-274754, OFFICIAL EASEMENT", AS DEDICATED HEREON, RECORDS OF RIVERSIDE COUNTY, CALIFORNIA. EXCLUDING ANY BUILDING SITES. N51°28'42"W(R) (R9) - DENOTES RECORD DATA PER RS 48/83. 12 INDICATES A "PRIVATE WATER EASEMENT" DECEMBER -25025 & DOCUMENT RECORDS. (R10) - DENOTES RECORD DATA CALTRANS R/W MAP NO. 000054. RESERVED HEREON. (R11) - DENOTES RECORD DATA PER RS 54/86 50' (M) - INDICATES MEASURED E ANDREW STREET (FORMERLY CANAL (PUBLIC STREE ( ) - INDICATES RECORD DATA AS NOTED. 11 RECORDED [ 2007—0725 3, 2008 AS [ F OFFICIAL R SNF - INDICATES SEARCHED NOTHING FOUND N55°58'31"E COVENANTS, CONDITIONS AND RESTRICTIONS FOR THIS MAP RECORDED 2024, AS DOCUMENT NO. ·24.00' LOT "B" OFFICIAL RECORDS OF RIVERSIDE COUNTY. INDICATES RESTRICTED ACCESS PARCEL 3 $\sqrt{8}$ 72.00° N34**°**01°29° PM 13745 89.00 15"W PMB 104/1 (4) ER QUITCLAIM 7 AS DOCUMEN RECORDED JU 8-0327244, BG LOT "P" ALLEY "H" (N34°01°1 7.45°R1) (PRIVATE STREET) **BOULEV** STREET) HANNAH WAY VACATED PER 3, 2007 AS DOCUMENT REC NO. 2008—03 <sup>2</sup>)<sub>N55'58'31"E</sub> N34°01'29"W (PRIVATE STREET) **BE** :20' **BUREN** (PUBLIC 15"W 1332. -1007.77 P HANNAH WAY (PRIVATE STREET) LOT "B" N16'33'47"W(R) N55°58'31"E 17 42.99' WAY N55°58'31"E ARLINGTON MANOR HANNAH (PRIVATE ST LOT "A SEE DETAIL "A" MB 25/59-60 $\Delta = 17^{\circ}27'42''$ ON SHEET 2 R=20.00' SEE L=6.10' DETAIL "E" of My ON THIS Δ=90°00'00" SHEET ي R=20.00'**LOT** L=31.42'89 R 44.00' N55°58'31"E 50.31 N34.01,29"W N60°35'23"W HANNAH WAY <del>-</del>10 26.83 (PRIVATE STREET) N55'58'31"E 99.44' LOT "F" 32.00' 67.44 HANNAH WAY 18 (2) (PRIVATE STREET) $\Delta = 51^{\circ}14'48''$ R=20.00'N55°58'31"E **P** L=17.89 <del>---</del>808.51 **ن**ې ک <del>---</del> 32.00' ALLEY "F" LOT "G" (PRIVATE STREET) ALLEY "E" N17°19'18"W `18.00 (PRIVATE STREET) (N56°00'00"E R3) (N56°23'03"E R8) 22.00 N04°43'42"E → N55\*58'55"E 761.65'(M) N55°58'31"E 6 <del>---</del>310.37° N55'58'45"E 207.00 SEE DETAIL "B' ON SHEET 2 Detail **"**f" SEE DETAIL "F" SCALE 1"=20' 60' ON THIS SHEET SHEET Δ=51°14'48" PORTION OF LOT 28 R=24.00'VILLAGE OF ARLINGTON L=21.47 MB 1/62 S.B.CO. → N55°58'31"E 296.45' **MONUMENT NOTES:** PARCEL 2, LL-37-989 HANNAH WAY (PRIVATE STREET) (10)-25.06° 1 FD. CHISELED MARKS ON SEWER MANHOLE PER RECORDED JUNE 22, 1999 AS N55°58'31"E 808.51' CITY OF RIVERSIDE TIE BOOK SHEET 9913. 42.00' <u>LOT "F"</u> -32.00' DOCUMENT NO. 1999-274754 FD. 3/4" IP, NO TAG, DOWN 0.2', PER TIE SHEET 6560, LYING OF OFFICIAL RECORDS. 104.00 S34°01'16"E 0.09' FROM RECORD POSITION. SET TAG "LS 5390". SNF, ESTABLISHED PER CITY OF RIVERSIDE TIE BOOK 13982, FALLS ON SEWER MANHOLE. NOTHING SET. FD. SPIKE & "LS 7024" WASHER, FLUSH PER PARCEL MAP **"D"** STREET) NO. 37351, PMB 246/23-25. N34.01,29"W SNF, ESTABLISHED PER CITY OF RIVERSIDE TIE BOOK C16102. SET SPIKE & WASHER STAMPED "LS 5390", FLUSH. **ALLEY** (PRIVATE 3 **"** FD. BRASS DISK IN WELL, STAMPED "STATE OF CALIFORNIA", DOWN 0.8' PER CALTRANS RIGHT OF WAY MAP NO. 000054-02. N34.01.29"W **LOT** FD 3/4" IP, NO TAG, FLUSH. ACCEPTED AS THE MOST SE'LY COR. OF ARLINGTON MANOR, MB 25/59-60. SET "LS 5390" TAG. 22' FD 3/4" IP, NO TAG, FLUSH. ACCEPTED AS ANGLE POINT IN 22' |8| SE'LY LINE OF ARLINGTON MANOR, MB 25/59-60, SEE DETAIL "D" SET "LS 5390" TAG. ON SHEET 4 FD 3/4" IP, WITH "ILLEGIBLE" TAG, FLUSH. ACCEPTED AS THE 107 9 MOST NE'LY COR. OF ARLINGTON MANOR, MB 25/59-60. SET - N50°37'00"E 276.17'(M) (N50°59'26"E 276.18'R8) STATE ROUTE 91 FD 3/4" IP, NO TAG, FLUSH. ACCEPTED AS ANGLE POINT IN CALIFORNIA DEPARTMENT OF 10 SE'LY LINE OF PARCEL MAP NO. 13745, PMB 104/1. SET TRANSPORTATION MONUMENT MAP NO. 204-822 GRAPHIC SCALE FD 3/4" IP, NO TAG, TOP BROKEN, DOWN 0.8'. ACCEPTED AS ANGLE POINT IN SE'LY LINE OF PM 13745, PMB 104/1, SET 1" IP & "LS 5390" TAG, FLUSH. SNF, ESTABLISHED PER CITY TIE SHEET 13983 AND CITY OF RIVERSIDE CONTROL. SET SPIKE AND WASHER, "LS 5390", FLUSH.

(IN FEET)1 inch = 40