

RPU'S GROUNDWATER ATLAS

Riverside Public Utilities


Board of Public Utilities

December 12, 2022

RiversideCA.gov

INTRODUCTION

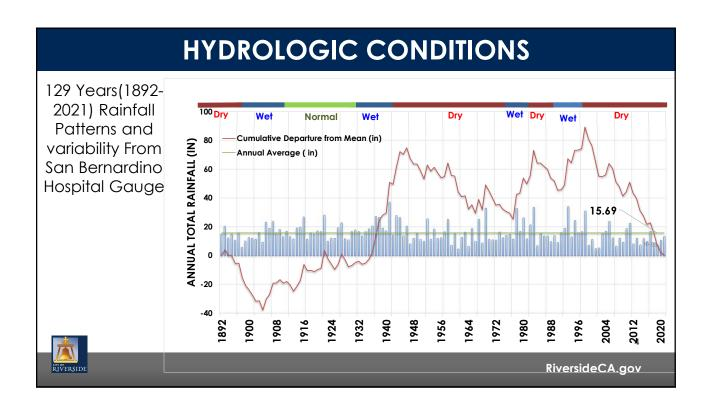
- 1. Atlas-style document
- 2. Current condition of the groundwater basins
- 3. Provide readable data
- 4. All data up to 2021
- 5. RPU Staff collaboration with WSC, Inc.

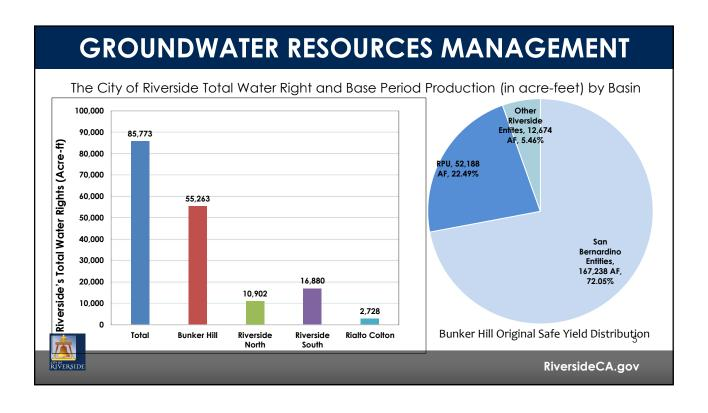


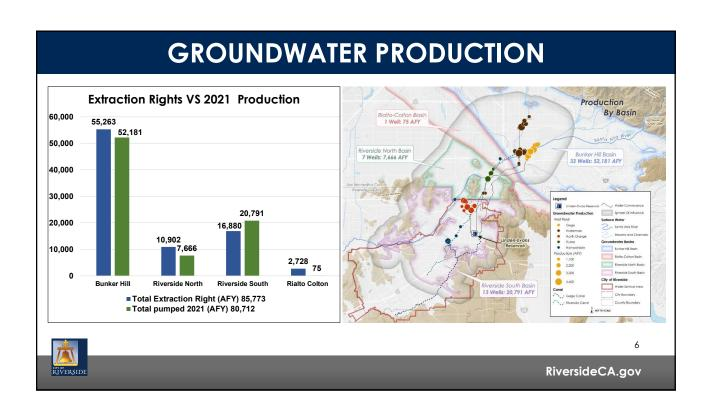


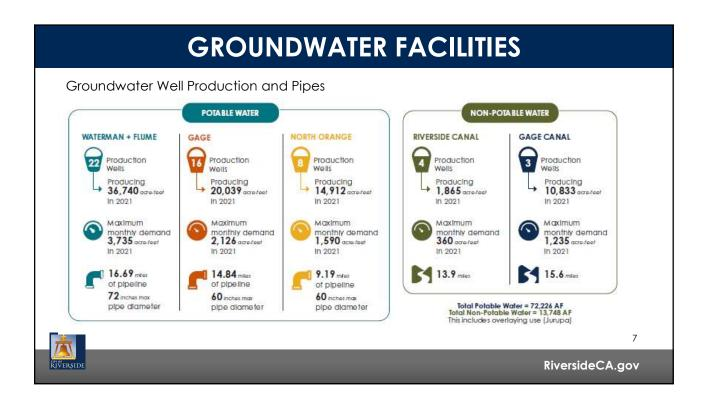
RiversideCA.gov

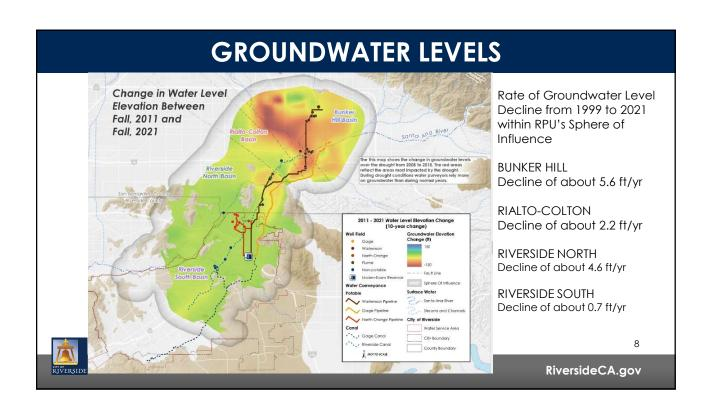
RPU produces water from four groundwater basins adjacent to the Santa Ana River, including the San Bernardino, Rialto-Colton, Riverside North, and Riverside South Basins.

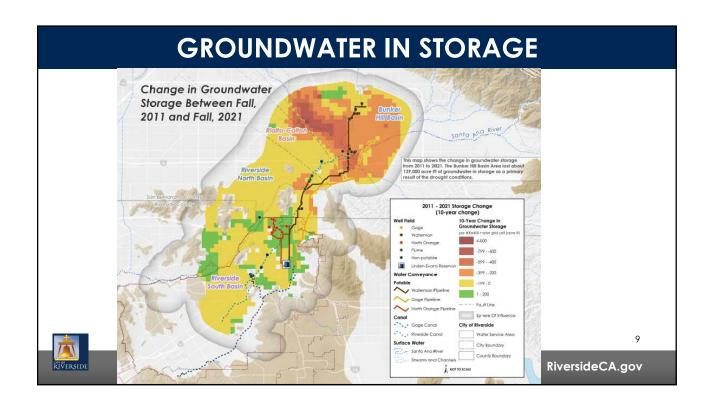





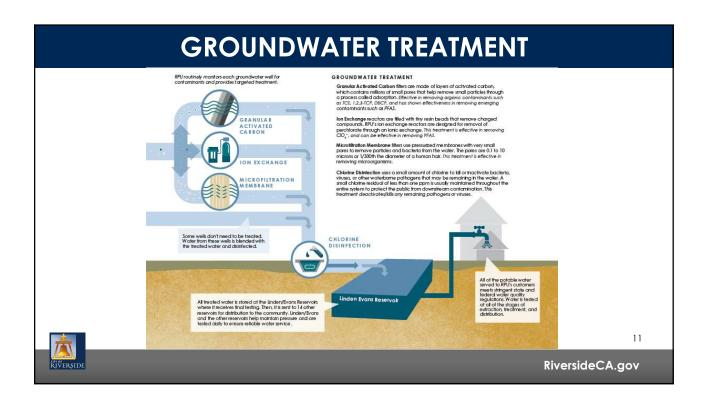












STRATEGIC PLAN ALIGNMENT



🚺 Strategic Priority 4 - Environmental Stewardship

Goal 4.2 – Sustainably manage local water resources to maximize reliability and advance water reuse to ensure safe, reliable, and affordable water to our community.

Cross –Cutting Threads



Community Trust













RiversideCA.gov

RECOMMENDATION

That the Board of Public Utilities receive an update on Riverside Public Utilities' 2021 Groundwater Atlas.



13

RiversideCA.gov