

Observance of GIS Day

Toby Soto
GIS Manager
Innovation and Technology Department

GISday

RiversideCa.gov

What is GIS?

 A Geographic Information System (GIS) lets us visualize, question, analyze, and interpret data to understand relationships, patterns, and trends.



Importance of GIS

- Provides a Frame of Reference
 - Where we were
 - Where we are
 - Where we're going
- Provides Awareness
- Provides Prudence
- Improves the Quality of Life



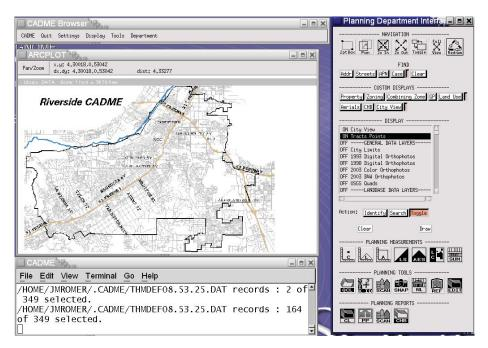
GISday

RiversideCa.gov

City's Use of GIS

- Early Adopter of GIS Technology
- All Departments either directly or indirectly use GIS
- Notable Uses
 - Citywide Custom GIS (CADME)
 - RPD and Fire Dashboards
 - Online Property Viewer Application
 - Open Data thru EngageRiverside.com
 - Interactive Map "Riverside Retail Story Map"







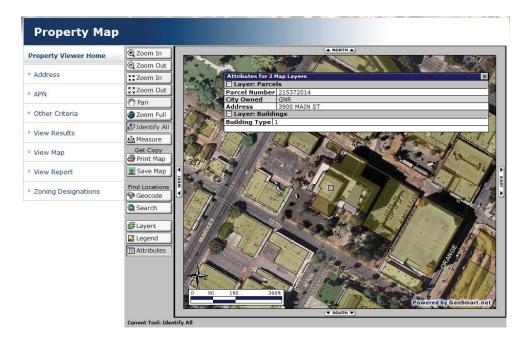
GISday

RiversideCa.gov

City's Use of GIS





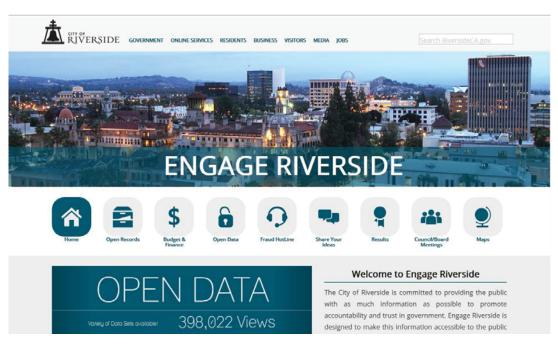




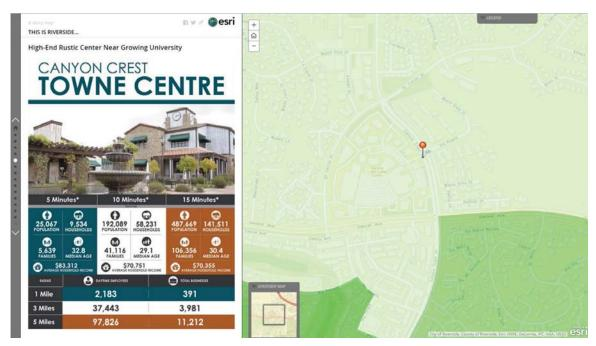


RiversideCa.gov

City's Use of GIS





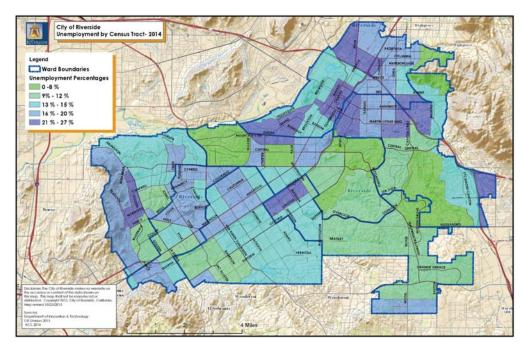




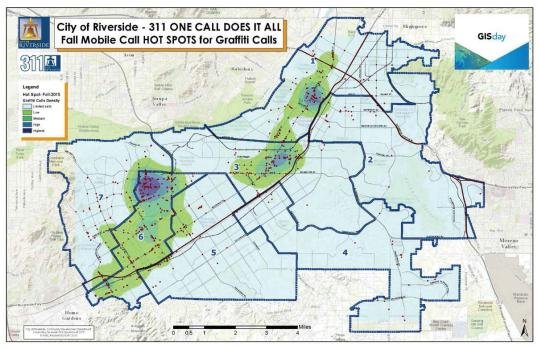
GISday

RiversideCa.gov

City's Use of GIS









GISday

RiversideCa.gov

What is GIS Day?

- International Day of Recognition for GIS users to demonstrate real-world applications that are making a difference in our society
- Celebrating on November 18th







City's GIS Day Activities



- City Hall 7th Floor
 - Open GIS Exhibit "GIS Providing Public Value"
 - From 11:30AM 1:30PM (Open to Staff and Public)
- 2. Riverside Metropolitan Museum
 - Family GIS Activities Focused on Cultural Connections
 1:30PM 4:30PM
 - Open from 9:00AM 5:00PM
- 3. Riverside Public Utilities Mission Square Bldg.

Map Gallery in Lobby

GISday

RiversideCa.gov

For More Information

www.riversideca.gov/gis

