

Exhibit 1 - P16-0292, Aerial

0 20 40 80 120 160 Feet

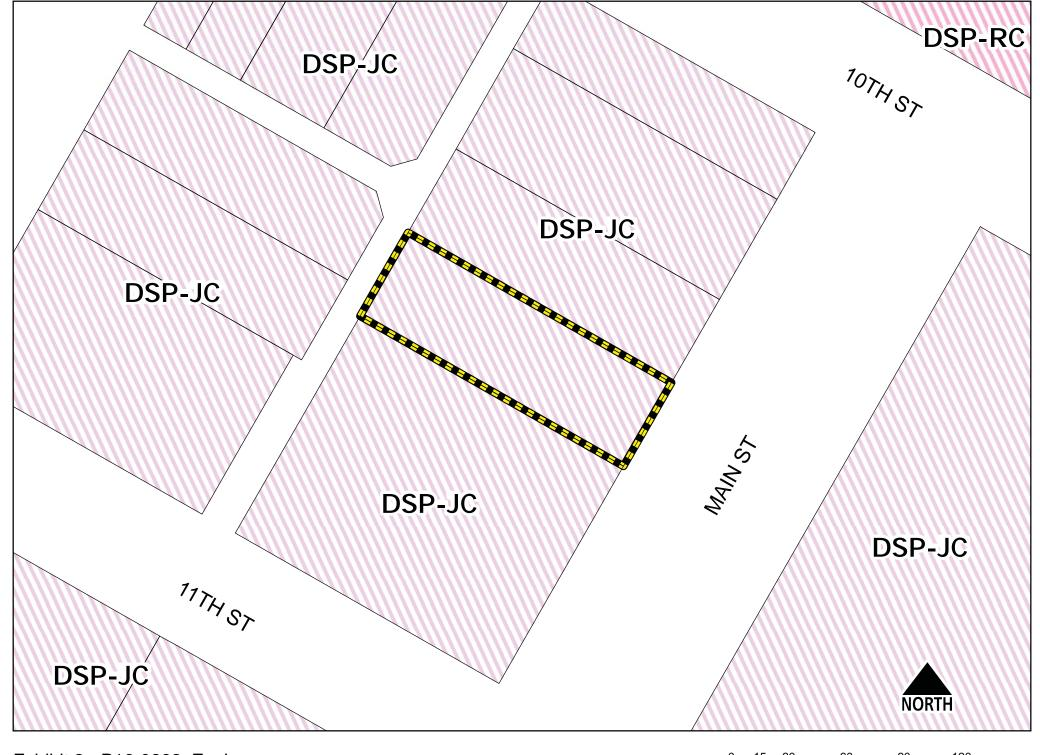



Exhibit 2 - P16-0292, Zoning

0 15 30 60 90 120 Feet



Front Elevation



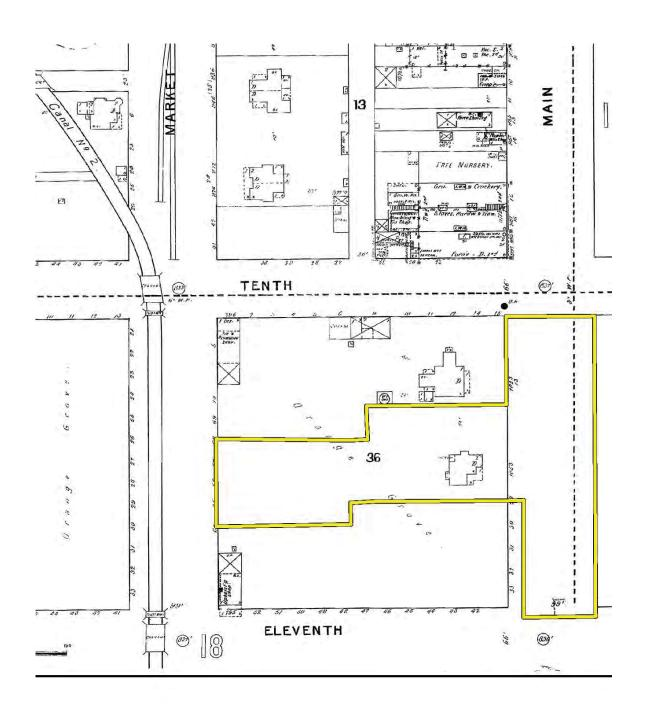
Rear Elevation

Exhibit 3 – P16-0292, Current Photos

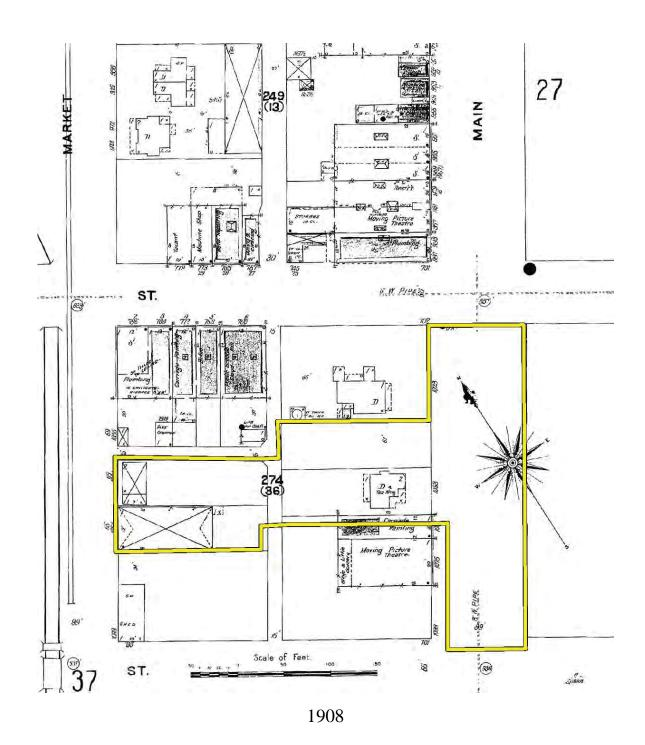


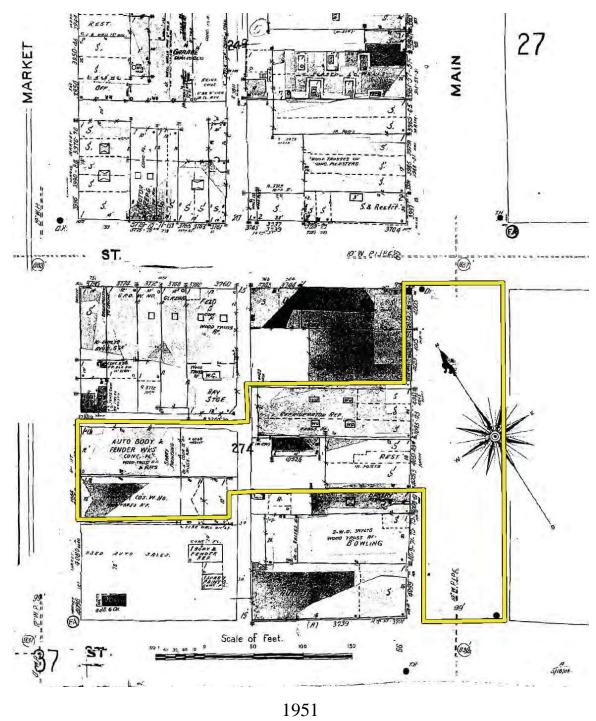
North (Side) Elevation

Exhibit 3 – Current Photos



1895





1).

Exhibit 4 – Historic Sanborn Maps

CULTURAL RESOURCES ASSESSMENT

CHOW ALLEY - 4049-4053 MAIN STREET

(ASSESSOR'S PARCEL NUMBERS 215-092-005, -010, and -011)

CITY OF RIVERSIDE RIVERSIDE COUNTY, CALIFORNIA

LSA

April 2016

CULTURAL RESOURCES ASSESSMENT

CHOW ALLEY - 4049-4053 MAIN STREET

(ASSESSOR'S PARCEL NUMBERS 215-092-005, 010, and -011)

CITY OF RIVERSIDE RIVERSIDE COUNTY, CALIFORNIA

Prepared for:

Ms. Erin Gettis, Associate AIA City Historic Preservation Officer Community Development Department 3900 Main Street Riverside, CA 92522

Prepared by:

Ms. Casey Tibbet, M.A. LSA 1500 Iowa Avenue, Suite 200 Riverside, California 92507

LSA Project No. CTR1601



April 2016

TABLE OF CONTENTS

MANAGEMENT SUMMARY	4
INTRODUCTION	
Project Area	
HISTORICAL OVERVIEW	11
METHODS	12
RECORDS SEARCH	12
ARCHIVAL RESEARCH	12
FIELD SURVEYS	12
RESULTS	13
RECORDS SEARCH	13
FIELD SURVEYS	14
ARCHIVAL RESEARCH	
SIGNIFICANCE EVALUATION	27
DEFINITIONS National Register of Historic Places California Register of Historical Resources City of Riverside	27 28
EVALUATION National Register (NR), California Register (CR), and Local Landmark Structure of Merit (SM) Conclusion	30 30
IMPACTS ASSESSMENT	32
DESCRIPTION OF PROPOSED PROJECT	33
IMPACTS ASSESSMENT	34
RECOMMENDATIONS Recommended Mitigation Measures Recommended Standard Conditions Other Recommendation	38 39
REFERENCES	40
Sources Cited	
Other Sources Used	41

FIGURES

Figure 1 – Regional and Project Location	8
Figure 2 – Project Area	9
Figure 3 – Mission Inn Historic District	
Figure 4 – Façade, view to the west	15
Figure 5 – North elevation, view to the southeast	15
Figure 6 – West (rear) elevation, view to the east	16
Figure 7 – Smaller rear addition, view to the southeast.	16
Figure 8 – Sanborn 1895	19
Figure 9 – Sanborn 1908	20
Figure 10 – Sanborn 1951	21
Figure 11 – Aerial image showing the project vicinity and the four multi-story buildings near the	
Courthouse	25
Figure 12 – Proposed Boundary For Mission Inn Historic District	2 <i>e</i>
Figure 13 – View southeast from the intersection of 10 th and Main streets showing 4001 Main Str	
on the right side of the photograph and the Courthouse partially visible on the left side	32
Figure 14 – 4015-4023 and 4001 Main Street. View to the northwest	33
Figure 15 – County Courthouse, 4050 Main Street. View to the southeast	

APPENDICES

A: NON-RESIDENTIAL BUILDINGS IN RIVERSIDE BY PILLAR

B: DEPARTMENT OF PARKS AND RECREATION (DPR) 523 FORMS

MANAGEMENT SUMMARY

LSA conducted a cultural resources assessment for Chow Alley located at 4049-4053 Main Street (Assessor's Parcel Numbers [APN] 215-092-005, 010, and -011) in the City of Riverside, Riverside County, California. The assessment included a records search, archival research, field surveys, and this report. The Project Area, which is partially in the locally designated Mission Inn Historic District, is currently developed with a one-story Art Deco style commercial building divided into two units (APN 215-092-011), paved parking areas (APN 215-092-005 and -010), and a segment of Main Street between 10th and 11th streets. The City of Riverside (City) proposes to construct an open air venue in the Project Area that provides a variety of food options and open space. To accommodate this project, the City proposes to close the segment of Main Street between 10th and 11th Streets to vehicular traffic and demolish the building at 4049-4053 Main Street. The building at 4049-4053 Main Street, as well as three buildings (4001, 4015-23, and 4050 Main Street) adjacent to the Project Area, are contributors to the Mission Inn Historic District and are therefore historical resources for the purposes of the California Environmental Quality Act (CEQA). The City, which is the Lead Agency for the project, required this study in compliance with CEQA as part of the environmental review process for the Chow Alley project.

The purpose of this study is to provide the City with the necessary information and analysis to determine whether the proposed project would cause substantial adverse changes to any historical resources that may exist in or around the Project Area, as mandated by CEQA. The building in the Project Area is a designated Structure of Merit under the City's Cultural Resources ordinance (Title 20) and a contributor to the locally designated Mission Inn Historic District, however, those designations were made more than 30 years ago and more recent evaluations (2003 and 2007) are conflicting. Therefore, this study includes a re-evaluation of the building to determine whether it still meets the Structure of Merit criteria. The City also requested that the related Mission Inn Historic District boundary be reviewed to determine whether it is still appropriate and that potential project impacts to the District and the three historical resources (4001, 4015-23, and 4050 Main Street) adjacent to the Project Area be assessed. The results of the study, including recommendations, are provided below.

Evaluation (4049-4053 Main Street)

The building at 4049-4053 Main Street has been completely altered from its original (1909) design and the Art Deco remodel (circa 1930) is only a modest and utilitarian interpretation of the style. It does not appear to be eligible for listing in the National Register of Historic Places (National Register), California Register of Historical Resources (California Register), or for local designation under any criteria.

LSA recommends to the City that the designation be repealed pursuant to the process outlined in Section 20.20.100 (Dedesignation) and illustrated in Section 20.20.120 (Designation Process in Flow Chart Form). If the building is dedesignated, it will no longer be a contributor to the Mission Inn Historic District or a historical resource for purposes of CEQA and the City may then make a finding of *No Impact* with regard to this building.

Mission Inn Historic District Boundary

The City Center Historic District was originally designated by the Cultural Heritage Board (CHB) on November 20, 1985 and renamed the Mission Inn Historic District by the CHB on June 18, 1986. The primary purposes for designating the District were to protect the relatively high concentration of resources in the downtown area and to guide complementary in-fill development within and adjacent to the District boundaries. Of particular concern was the County Courthouse and the possibility of inappropriate modern development that might occur adjacent to it. In an effort to protect its setting from modern intrusions, the Courthouse and four nearby historic-period buildings were included in the District despite being visually and physically cut off from the core of the District by the City Hall complex. Since 1985, considerable development has occurred south of the Courthouse, further weakening this area's connection to the District.

LSA recommends to the City that the southwestern boundary of the Mission Inn Historic District be shifted to the northeast side of 9th Street, with the exception of the Pritchard Building at 3506-3544 9th Street (APN 215-373-008) across from the Post Office parking lot. The contributing buildings no longer within the District will retain their current local designations as Landmarks or Structures of Merit and their status as historical resources for purposes of CEQA, unless re-evaluated as no longer meeting the applicable criteria and formally dedesignated.

Potential Project Impacts

Potential project impacts were assessed using the *Secretary of the Interior's Standards (SOIS) for the Treatment of Historic Properties*. Projects that meet the SOIS are considered to be mitigated to a level that is less than significant. The SOIS are divided into four categories: preservation, restoration, rehabilitation, and reconstruction. In this case, application of the *Standards* for Rehabilitation is most appropriate.

As a result of this assessment, it was determined that with recommended mitigation measures the proposed project will not result in any substantial adverse changes to the significance of the Mission Inn Historic District or the three historical resources (4001, 4015-4023, and 4050 Main Street) adjacent to the Project Area.

Recommended Mitigation Measures

- 1. Prior to issuance of a demolition permit, the City shall dedesignate the building at 4049-4053 Main Street.
- 2. Project plans shall include the following notes:
 - a. All reasonable care shall be taken to preserve and protect the exterior of the building at 4015-4023 Main Street during removal of the adjacent structure. Any damage to the exterior of the building at 4015-4023 Main Street shall be repaired in a historically appropriate manner that matches the original wall in texture, materials, and colors, subject to approval by the City's Historic Preservation Officer, her representative, or other qualified professional.
 - b. Existing historic-period streetlights, street trees, curbs, and sidewalks within the existing right-of-way shall be protected and preserved in place. The existing curb, parkway, and sidewalk configuration adjacent to the Courthouse (4050 Main Street) will be preserved and protected in place.

- c. Any deteriorated historic features shall be repaired rather than replaced. Where the severity of deterioration requires replacement of a character-defining feature, the new feature shall match the old in design, color, texture, and other visual qualities and, where possible, materials and approved by the City's Historic Preservation Officer, her representative, or other qualified professional. Replacement of missing features shall be substantiated by documentary, physical, or pictorial evidence.
- d. No chemical or physical treatments, such as sandblasting, that cause damage to historic materials will be used. The surface cleaning of structures, if appropriate, shall be undertaken using the gentlest means possible subject to approval by the City's Historic Preservation Officer, her representative, or other qualified professional.
- 3. All earth-disturbing activity within the Project Area will be monitored by a qualified archaeologist. In the event archaeological resources are identified during earthmoving activities, further work in the area should be halted until the nature and significance of the find can be assessed by a qualified archaeologist.

Recommended Standard Conditions

1. If human remains are encountered, State Health and Safety Code Section 7050.5 states that no further disturbance shall occur until the County Coroner has made a determination of origin and disposition pursuant to Public Resources Code (PRC) Section 5097.98. The County Coroner must be notified of the find immediately. If the remains are determined to be prehistoric, the Coroner will notify the Native American Heritage Commission (NAHC), which will determine and notify a Most Likely Descendent (MLD). With the permission of the landowner or his/her authorized representative, the MLD may inspect the site of the discovery. The MLD shall complete the inspection within 48 hours of notification by the NAHC. The MLD may recommend scientific removal and nondestructive analysis of human remains and items associated with Native American burials.

Other Recommendations

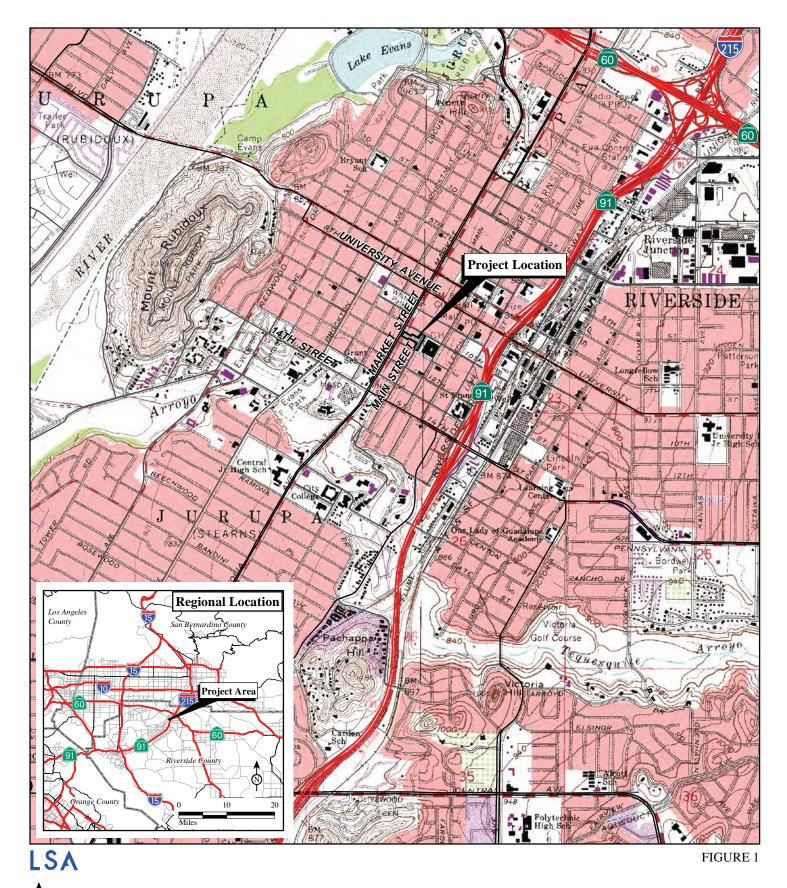
1. The Mission Inn Historic District boundary should be shifted to the northeast side of 9th Street with the exception of the property at 3506-344 9th Street across from the Post Office parking lot. The eight contributing properties that would be removed from the District would retain their current designations as Landmarks or Structures of Merit.

INTRODUCTION

LSA is under contract to the City to conduct a cultural resources assessment for the Chow Alley project located at 4049-4053 Main Street (APNs 215-092-005, -010, and -011) in the City of Riverside, California. The Project Area includes a one-story Art Deco style commercial building (APN 215-092-011), paved parking areas (APNs 215-092-005 and -010), and a segment of Main Street between 10th and 11th Streets (Figures 1-3). The building is proposed for demolition to facilitate development an open air venue that provides a variety of food options and open space. This assessment was completed pursuant to the requirements of CEQA and the City of Riverside's Cultural Resources Ordinance (Title 20 of Municipal Code). The purpose of the study is to provide the City with the necessary information and analysis to determine whether the proposed project would cause substantial adverse changes to any historical resources that may exist in or around the Project Area, as mandated by CEQA and to determine whether the Mission Inn Historic District boundary is still appropriate.

Project Area

The roughly T-shaped Project Area is located in an unsectioned portion of Township South, Range West, on the U.S. Geological Survey (USGS) *Riverside West* 7.5-minute quadrangle map (Figure 1). More specifically, it is located in the original Mile Square area of the City, as well as the Mission Inn Historic District, and the Justice Center district in the Riverside Downtown Specific Plan. Surrounding properties include the Riverside County Courthouse (4050 Main Street), the Provident Bank Building (4001 Main Street), an eight-story office building (4075 Main Street), court buildings, a parking garage, and small commercial buildings.



0 1000 200

Chow Alley

Regional and Project Location

SOURCE: USGS 7.5' Quads: Riverside East (80); Riverside West (80), CA; Riverside County, 2015.



Φ

FEET
SOURCE: ESRI World Imagery, 2012; Riverside County, 2015

 $Chow\,Alley$



HISTORICAL OVERVIEW

In 2007, LSA prepared a cultural resources assessment for a project that included the subject Project Area. The following brief historical background was excerpted (with minor changes) from that report.

Prior to the founding of Riverside in 1870, the area had long been inhabited by three Native American groups, including Gabrieliño, Serrano, and Cahuilla. European explorers headed by Juan Bautista de Anza arrived in the Riverside area between 1772 and 1776, and the area soon came under Mission San Gabriel's sphere of influence. After the Mexican government secularized the missions in 1834, they divided mission lands into several large land grants to influential Mexican families, including families headed by Juan Bandini and Lorenzo Trujillo. In turn, these grant holders sold portions of their lands to European ranchers like Louis Robidoux and Cornelius Jensen, as well as American real estate speculators like Abel Stearns and others. In 1844, Juan Bandini gave a portion of his lands, known as the Bandini Donation, to settlers from New Mexico (Brown and Boyd 1922; Robinson 1948).

The City of Riverside began as a colony created by John W. North, an abolitionist, temperance-minded judge and real estate speculator from upstate New York, and James Greaves, his associate and fellow speculator. North and Greaves formed the Southern California Colony Association and attracted colonists from eastern and Midwestern cities eager to live in a warmer climate on inexpensive land. They created the Mile Square in 1870, a plot of land where colonists would first settle and set up shops, churches, and offices. The Project Area is located within the original Mile Square (Patterson, 1996).

The block bounded by Market, Main, 10th, and 11th Streets, where the Project Area is located, was re-subdivided by C.J. Gills in 1887 (City of Riverside, 1887). The block developed slowly until 1904, when the Riverside County Courthouse was constructed on the southeast side of Main Street adjacent to the current Project Area. This prompted an increase in development from 1909-1920 (City Directories 1909-1960). By 1930, the block was developed with one-story commercial buildings occupied by grocery stores and general merchandise, which continued through the 1960s. Although there is an eight-story office building adjacent to the Project Area, the other buildings on the block are low in scale. The building at 4045 Main Street, adjacent to the north of the building at 4049-53 Main Street, was demolished circa 1980. The block has remained mostly occupied by low scale retail storefronts, though in the mid-2000s these stores had periods of vacancy and efforts to reestablish retail business in the block has met with limited success.

METHODS

RECORDS SEARCH

On January 21, 2016, a records search was performed by LSA archaeologist Gini Austerman at the Eastern Information Center (EIC) located at the University of California, Riverside. It included a review of all recorded historic and prehistoric archaeological sites within the Project Area and the surrounding one-block area, as well as a review of known cultural resource survey and excavation reports. In addition, the California State Historic Property Data File (HPD), which includes the National Register, California Historical Landmarks (CHL), California Points of Historical Interest (CPHI), various local historic registers and historic maps were reviewed.

ARCHIVAL RESEARCH

In 2007, LSA completed a cultural resources assessment for a project that included the subject Project Area. At that time, a considerable amount of research was conducted on the subject building. Research sources included, but were not limited to, Sanborn and other historic maps, aerial photographs, building permits, city directories, Riverside County Assessor records, Riverside Metropolitan Museum Archives, local newspapers, the City of Riverside's Historic Resources Database, and other miscellaneous publications. In 2016, as part of the current effort, LSA reviewed the previous report, conducted follow-up research at the Riverside Metropolitan Museum, reviewed information on file at the City, and completed various online newspaper and genealogy searches.

FIELD SURVEYS

On January 7, 2016, LSA archaeologist Gini Austerman conducted a reconnaissance pedestrian survey of the Project Area. Portions of the property were surveyed in systematic parallel transects. No exposed soil was evident within the Project Area. The purpose of this survey was to identify and document any cultural resources that might be exposed and to locate areas within the Project Area that might be sensitive for cultural resources.

Also on January 7, 2016, LSA architectural historian Casey Tibbet conducted the intensive-level architectural survey of the building in the Project Area. During the survey, Ms. Tibbet took numerous photographs of the exterior of the building and made detailed notations regarding the structural and architectural characteristics and current conditions of the building and associated features. She then conducted a brief reconnaissance survey of the vicinity to look at some of the nearby buildings in the Mission Inn Historic District.

RESULTS

RECORDS SEARCH

Data from the EIC noted one cultural resource within the Project Area and six in the surrounding one-block radius. These sites consist of four historic-period commercial buildings, one historic water conveyance canal, and two historic-period refuse deposits (both of which have been destroyed).

Table A lists the cultural resources within the limits of the records search that are mapped, documented on DPR forms, and on file at the EIC. All of the resources are within the *Riverside West*, *CA*, USGS 7.5' quadrangle. More detailed descriptions of the cultural resources that are of particular interest because they indicate a likelihood for similar resources within the Project Area are provided after the table.

Table A – Mapped Cultural Resources

Primary #	Address	Description	Location	
33-11721	4049-4053 Main Street	commercial building	Within the Project Area	
33-4791	NA	Riverside Lower Canal	One block west of the Project Area	
33-8811	4060 Orange Street	commercial building	Across the street from the Project Area	
33-11006	3570 9 th Street	historic refuse site	One block northeast of the Project Area	
33-11852	4001 Main Street	commercial building	Two buildings to the north of the Project Area	
33-11719	4015-4023 Main Street	commercial building	Adjacent to the Project Area	
33-13917	Orange/9 th Streets	historic refuse site	Less than one block northeast of the Project Area	

33-11721 (**4049-53 Main Street**). This site is within the Project Area and was originally recorded in 2006 by Tanya Rathbun Sorrell. The Project Area was developed as early as 1894 with a residence. The current one-story brick retail building was built in 1909 and has been remodeled over the years. The City Dump was not established until 1910 (Sorrell 2007); prior to this date refuse was typically deposited or incinerated within the property.

33-11719 (**4015-23 Main Street**). This property, recorded in 2007, is adjacent to the north of the Project Area. Prior to 1931, the property was developed with a residence (1894) and an auto shed (1924). The property was developed for commercial use by 1931 (Sorrell 2007).

33-11006 and 33-13917. These sites consist of two household refuse deposits and were documented approximately 0.15 and 0.20 miles respectively from the Project Area. Site 33-11006 was recorded in 2001 by Steven Alexandrowicz as containing primarily household refuse. Site 33-13917, recorded in 2004 by Josh Smallwood, is also a refuse deposit which contained burnt remnants. Both of these sites were discovered during construction demolition and construction grading.

Data from the EIC indicates that there have been no previous cultural resource studies conducted in the Project Area. Although the project was surveyed in 2006, the related report is not on file at the EIC, but is on file at the City of Riverside (Sorrell 2007).

FIELD SURVEYS

Archaeological Survey. No exposed soil surface was observed in the Project Area. The entire Project Area is paved and/or developed with a building. Within the asphalt parking area behind the building several features were observed, including a manhole cover and several metal footing/post brackets. The manhole cover is likely related to underground utility pipes and the metal post brackets are probably remnants from a covered parking structure or outdoor patio cover that has since been removed.

Architectural Survey. The architectural field survey resulted in the documentation of one historic-period architectural resource in the Project Area (Figures 4-7). This one-story commercial building with modest Art Deco elements is irregular in plan and constructed of brick with a cinder block rear addition and a band of vertical boards in the façade above the storefronts. The brick and block have been painted and/or covered with stucco. The low-pitched gabled roof is screened from view by a parapet that is stepped on the north (side) and west (rear) elevations.

The southeast-facing façade features stepped pilasters at the north and south ends of the façade (Figure 4). A half-height pilaster divides the façade into two storefronts, both of which have aluminum-framed glass storefronts. Although the door in each storefront appears to be centered and features a transom, the surrounding window configurations are different. The southern storefront (4053 Main Street) has a large single panel of glass on the south side of the door with two vertical-rectangular panels on the north side. The northern storefront (4049 Main Street) has four panels on each side of the door (one over three). A cloth awning is above the southern storefront while only the metal awning frame remains on the northern storefront, revealing a band of vertical boards.

The south side elevation is attached to an adjacent building, and because the north side elevation was also attached to a building (demolished ca. 1980), it retains no decorative detail or fenestration, but does include a plywood patch (Figure 5). The rear elevation includes a large concrete block addition and a smaller addition that appears to be constructed of concrete covered by plaster (Figure 6). The concrete block addition has two doors. The rear of the original building has an aluminum-framed glass storefront-type rear entrance for 4049 Main Street and the original brick construction can be seen where damage to the building has occurred. The smaller addition includes an aluminum-framed glass door and sidelight sheltered by a flat canopy and a slightly recessed window with a narrow metal frame (Figure 7). Chicken wire is embedded in the window glass, which is broken.

Based on research (discussed below), alterations to the building include removal of the original faux stone veneer, wood framed storefront windows, and a galvanized iron cornice on the front elevation (Pillar Collection 1909), remodeling to create two storefronts, and additions to the rear of the building.



Figure 4 – Façade, view to the west (1/7/2016)



Figure 5 – North elevation, view to the southeast (1/7/2016)



Figure 6 – West (rear) elevation, view to the east (1/7/2016).



Figure 7 – Smaller rear addition, view to the southeast (1/7/2016).

ARCHIVAL RESEARCH

Archival research was conducted to determine the general history of the area and the subject property, including the people associated with the building in the Project Area. Based on that information, relevant historic contexts were developed. In addition, research revealed previous studies that included the Project Area. The Project Area history, historic contexts, and previous studies are discussed below.

Project Area History. Historic maps indicate that as early as 1887 the Project Area was developed with an orange grove (Sanborn Fire Insurance Map 1887). By 1895, the Project Area was developed with a two-story residence, which had the address 1053 Main Street, and the remainder of the block included a larger one-story residence (1023 Main Street), a corral, a tin and plumbing shop with an office, an upholstering shop, and an orange grove (Sanborn Fire Insurance Map 1895; Figure 8). The orange groves were gone and most of the block was developed with residential and commercial uses by 1908 (Sanborn Fire Insurance Map 1908; Figure 9). City directories reveal that the residence at 1053 Main Street was occupied by the Gosney family in 1905, Walter Austin in 1906, and several unrelated women in 1907, who appear to have been employed in the medical field (Ancestry.com). However, building permits reveal that in 1909 the property was owned by Fred H. Freeman, who commissioned local architect Seeley L. Pillar to design a "1-story brick store building" (City of Riverside 1909; Pillar Collection 1909: cover sheet). According to Pillar's specifications for the building it was designed as a brick building with faux stone veneer, wood framed storefront windows, and a galvanized iron cornice on the front elevation (Pillar Collection 1909). Although originally designed as space for a single occupant, it was later divided into two units (Figure 10).

Fred H. Freeman was born in about 1855 in New Hampshire and married Ida (nee Brayman) Freeman around 1881 (Ancestry.com). From 1905 to 1907, Mr. Freeman was listed as the proprietor of Bonita Dairy generally located at Pennsylvania and Chicago Avenues in Riverside, and as an orchardist living at 961 Pennsylvania Avenue (Ancestry.com). In 1910, he was in real estate, working in the Crescent Building, which was designed for him and S. S. Patterson by local architect Seeley L. Pillar in 1909 (Ibid.; Heck 1999). The Crescent Building was a two-story brick garage and office located on the south side of 8th Street (now University Avenue) between Lemon and Lime (Heck 1999). The Crescent Building may be the two-story building located at 3452 University Avenue, but this has not been verified as the earliest permit found for that address dates to 1918 and is for a sewer hookup. From 1911 to at least 1913, Freeman was listed as Crescent Real Estate Co. at various locations, but no listing for him at 1053 Main Street was found, making it likely that this was a speculative venture for him (Ibid.).

According to information from the Pillar Collection at the Riverside Metropolitan Museum, "Seeley Lorenzo Pillar (1865-1968) arrived in Riverside from Ontario Canada in 1887. He worked first as a handyman, then as a construction worker and went on to become a foreman with John E. Porter, contractor for the Loring Building, the Rubidoux Block and the Presbyterian Church, all built before 1900. Pillar started his own building contracting business and by 1901 was a licensed architect. Most of his buildings were built before 1920. He designed the Backstrand and Grout building at the southwest corner of 7th and Main, the Arlington Branch of the Riverside Library, the Hemet Library, the old Bryant School, and Grace Methodist Church at 8th and Victoria. Among the homes he did were those of Fred Speich, Ike Logan and J. H. Pratt" (Heck 1999:1). Pillar built at least two other buildings for Mr. Freeman. A list of Pillar's non-residential buildings in Riverside has been adapted from a larger list included in the Pillar Collection and is attached as Appendix A.

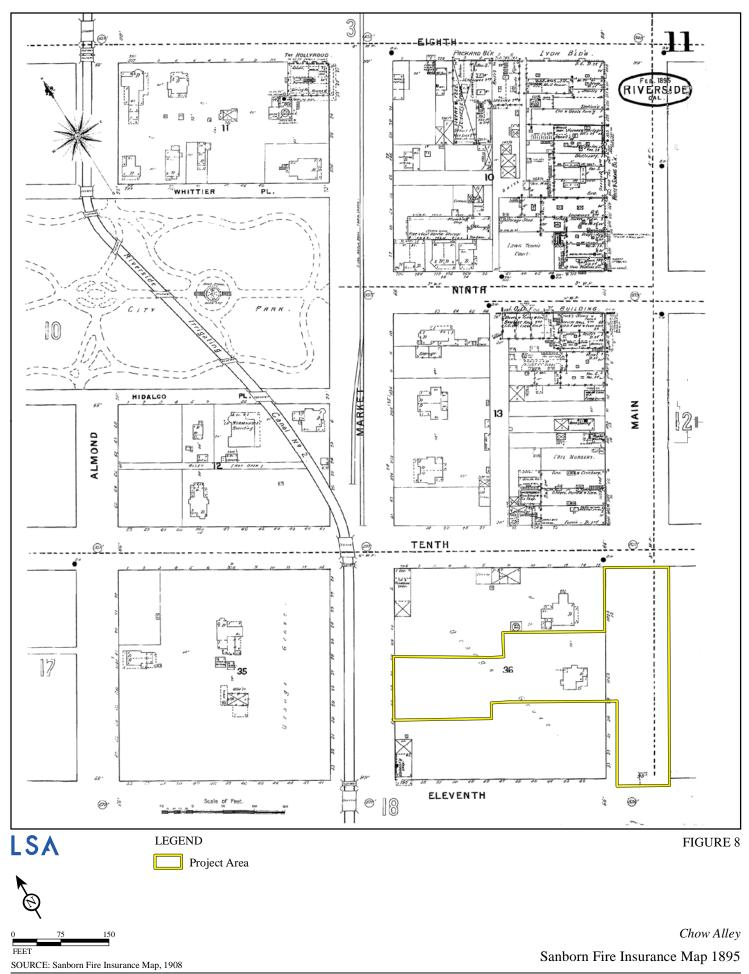
No information regarding the use of the building or its owners was found for the period between 1909 and 1910. A 1912 building permit was issued to owner J. P. Brown for a garage, but it appears that Brown either leased or sold the building to the Clatworthy Company (City of Riverside 1912; Ancestry.com). In 1911, the Clatworthy Company, funeral directors, is listed at 1053 Main Street (Ancestry.com). William C. Clatworthy was born in England around 1856 and came to the United States in 1886 (Ibid.). In 1910, Mr. Clatworthy was renting a home in Redlands with his wife Eliza, their two boys Stanford and William E., and his two step-daughters Lois and Ethel (Ancestry.com). At that time, he was listed as proprietor and undertaker (Ibid.). From 1911 to 1915, the Clatworthy Company or Clatworthy & Bogue (beginning in 1914) were listed at 1053 Main Street (Ibid.). In 1916, Mr. Clatworthy was simply listed as "embalmer" at 1053 Main Street (Ibid.). By 1920, he was a widower and had moved to Santa Monica where he rented a home and was listed as "proprietor and undertaker" (Ibid.). He died in 1932 (Ibid.).

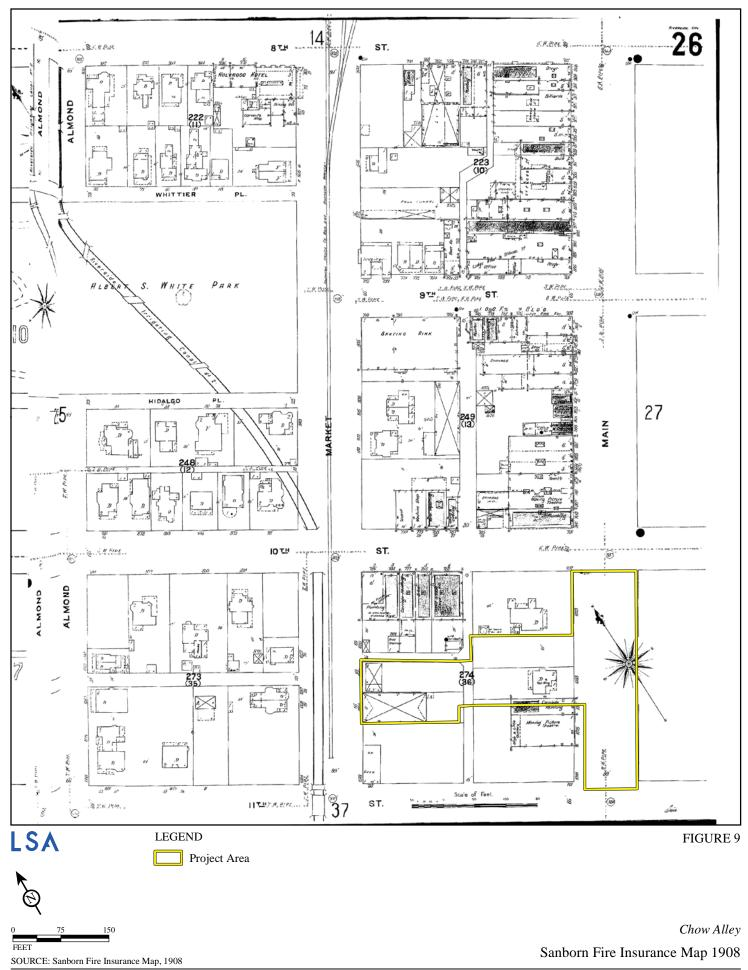
In 1918 and 1921, J. H. Flinn, undertaker, was listed at 1053 Main Street (Ancestry.com). In 1925, Sevaly and Williamson Grocery is listed at this address, and from 1925 through 1927 the grocery seems to have included Pacific Coffee Stores Co. (1925 and 1927), Henry Sevaly Fruit (1925 and 1926), and Julian A. Wilson meats (1925 and 1927; Ibid.). Very little additional information was found regarding these businesses or the people associated with them.

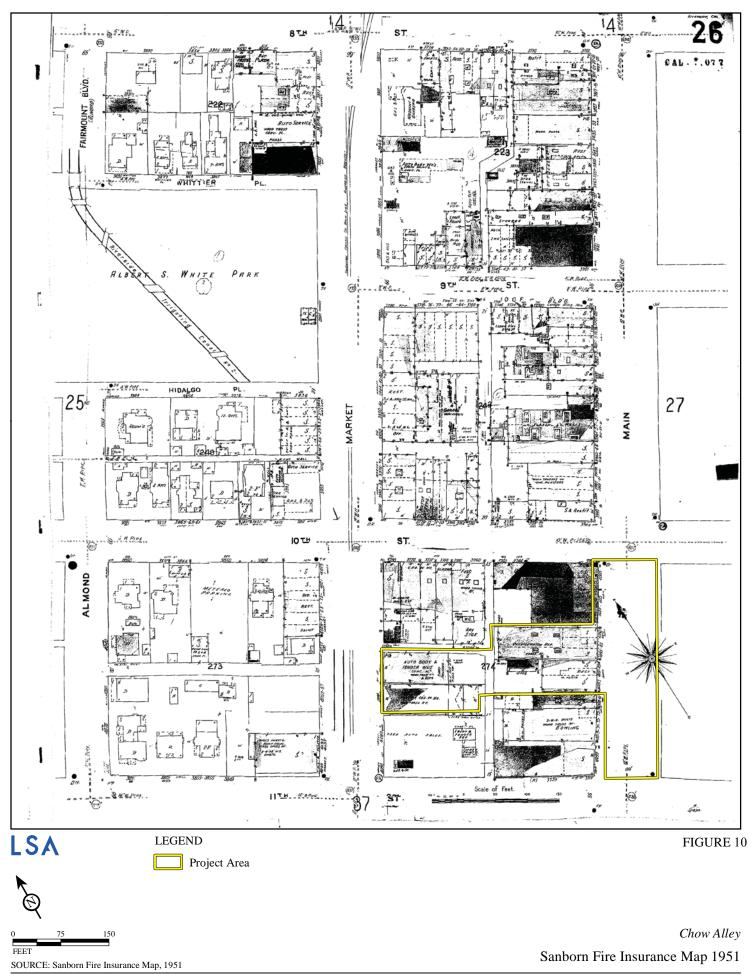
By 1930, city directories show that the address had changed from 1053 Main Street to 4053 Main Street (Ancestry.com). From 1929 to 1937 the building was occupied by a Safeway grocery store, which operated two other grocery stores in Riverside (Sorrell 2007). Although no permits were found from the period between 1912 and 1978, it is clear that the building was remodeled. The decorative detailing was removed and pilasters were added at the north and south ends of the façade with minor Art Deco detailing. This likely occurred in the early 1930s when the Art Deco style was popular and the building was owned or operated by Safeway, which had at least two other Art Deco style buildings in Riverside in the 1930s (Sorrell 2007).

In 1937, the city directory lists businesses at 4049, 4051, and 4053 Main Street, all of which appear to correspond to the subject building although no permits were found for dividing the building into separate units (Figure 10; Sanborn Fire Insurance Map 1951). By 1952, there are only listings for 4049 and 4053 Main Street. Mission Meat Market is listed at 4053 Main Street from 1939 to 1955 and radio related businesses are listed at 4049 Main Street from at least 1941 to 1955 (Ancestry.com).

Little information was found regarding occupants and/or changes to the building during the 1955-1978 period. Between 1978 and 2004, several permits were issued mostly for signs, tenant improvements, repairs to five skylights (4053 Main Street), and re-roofing. In November 1985, the property was included in the Mission Inn Historic District and, as a contributor to the district was automatically designated a Structure of Merit (Cultural Heritage Board 1985). Sometime since 2007, the attached rear garage was removed although no permit was found for that work (Sorrell 2007). The building has remained divided into two units, each with a primary entrance on Main Street. Currently, it appears to be vacant.







Historic Context. Based on the information discussed above, historic contexts that were considered potentially relevant to the Project Area included: architect Seeley L. Pillar; contractor Cresmer Manufacturing Company; and Art Deco architecture. However, because of its extensive interior and exterior alterations (described above) it no longer reflects the original Pillar design or Cresmer craftsmanship. Therefore, it does not warrant consideration for its association with Pillar or Cresmer. However, it does retain elements of the Art Deco remodel that likely occurred in the late 1920s or early 1930s.

Art Deco Architecture.¹ Art Deco architecture emerged out of the 1925 Paris Expo as a determined and purposeful rejection of earlier, more organic and traditional styles such as Craftsman, Beaux-Arts, and period revival styles. The forward-reaching embrace of the machine age celebrated by Art Deco architecture is exemplified by clean, geometric massing and ornamentation consisting of bold zigzags, streamlines, chevrons, sunbursts, and stylized floral designs. The extent of ornament on Art Deco-styled buildings varied from rich and ornate to the merest suggestion of efficient machine production. Many excellent examples of Art Deco architecture can be found in Los Angeles, including the Pellessier building (now the Wiltern Theatre), Los Angeles City Hall, and the Eastern Columbia Building (Kidney 1974; Whiffen and Koeper 1990).

Art Deco style had a more modest presence in Riverside; the style was somewhat popular for commercial buildings from 1925-1940. In reviewing the City's Historic Resources Database and a windshield survey of the city, it appears that at least 11 buildings with Art Deco detailing remain in the city.

Table B: Buildings constructed in the Art Deco style or with Art Deco decoration in Riverside.

Address	Year built	Description	Comments	
2626 Kansas Avenue	1946		Industrial building. Does not appear to	
			have been evaluated.	
3720 Main Street	1937	Sears	Structure of Merit	
			District Contributor	
3824 Main Street	1929	S.H. Kress & Co.	Cresmer Manufacturing Co.	
		Building	Structure of Merit	
		C	District Contributor	
4015-23 Main Street	1924		Structure of Merit	
			District Contributor	
4049-53 Main Street	1909		S. L. Pillar (architect in 1909); Cresmer	
	ca 1930 remodel		Manufacturing Co. (builder in 1909)	
			Structure of Merit #302	
			District Contributor	
4135 Market Street	1935	Service station	General Petroleum (builder).	
			Evaluated as appearing eligible for	
			local designation (2013).	
4199 Market Street	1929	Firestone	Nethery and Son (builder).	
	1957 addition		Evaluated as not eligible for listing or	
			designation (2003)	
4205-4241 Market Street	1938	De Anza Theater		

¹ This section is excerpted from Sorrell 2007.

-

Address	Year built	Description	Comments	
3506-3544 9 th Street	1912	T.C. Pritchard	Structure of Merit #275	
	1926 alterations	Building		
4202 10 th Street	1924	Church	H. E. Griffith (builder).	
3550-3660 University	1922		Commercial building with alterations;	
Avenue			Structure of Merit	
			District Contributor	

Previous Studies. In 1977, the building was surveyed by Charles Hall Page and Associates, Inc. as part of a citywide reconnaissance-level survey, but was not evaluated for significance at that time. In 1985, the Mission Inn Historic District, which includes this property, was adopted and, as a result, this building and many others in the district were designated Structures of Merit.

In 2003, the building was surveyed by Myra L. Frank and Associates as part of a larger survey of the downtown area. That survey did not include a significance discussion, but evaluated the building as being potentially eligible for the California Register based solely on it being a locally designated Structure of Merit. The survey also recommended that the Mission Inn Historic District boundaries be revised to exclude the area south of City Hall, which would result in the subject building being removed from the district. The City has not taken any action on this recommendation and the building is currently included in, and considered a contributor to the District.

In 2007, the building was re-evaluated by LSA as part of a proposed project that never came to fruition. The 2007 study concluded that the building at 4049-53 Main Street no longer meets the criteria for local designation and recommended that an application be submitted to repeal the designation on this building.

Mission Inn Historic District

The City Center Historic District was originally designated by the CHB on November 20, 1985 and renamed the Mission Inn Historic District by the CHB on June 18, 1986 (Figure 3). Along with the designation in 1985, all of the District contributors were automatically designated Structures of Merit unless they already had a higher designation. The primary purposes for designating the District and contributors were to protect the Mission Inn and the relatively high concentration of resources in the downtown area around the Inn, and to guide complementary in-fill development within and adjacent to the District boundaries. Prior to designation, there were 24 individually designated buildings in the proposed District, 18 Landmarks and 6 Structures of Merit. All but two of these, the County Courthouse (4050 Main Street) and the M. H. Lerner building (3605-3649 10th Street), both designated Landmarks, were located northeast of 9th Street.

Although visually and physically cut off from the core of the District by a large parking garage and the City Hall complex, the County Courthouse and the possibility of inappropriate in-fill development near this important building was of particular concern at the time. In an effort to have some influence over future development, the Courthouse was included in the District. In addition, seven other relatively isolated historic-period buildings southwest of 9th Street were also captured by the District boundaries.

Table C. District Contributors Southwest of 9th Street

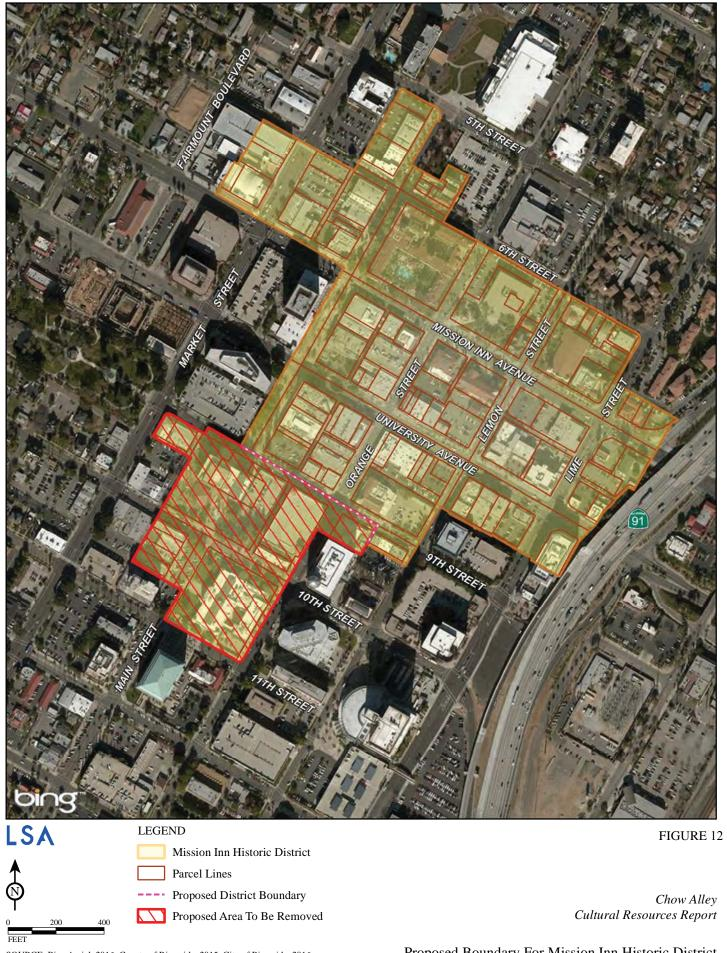
Address Name		Year Built	Designation
3506-3544 9 th Street	Pritchard building	1912/1926	Structure of Merit
3760-3778 9 th Street	Commercial building	1900	Structure of Merit
3900-3920 Market Street	White Park building	1924	Landmark
3605-3649 10 th Street	M.H. Lerner building	1927	Landmark
4001 Main Street	Provident Bank	1925	Structure of Merit (evaluated in 2007 as meeting Landmark criteria)
4015-4023 Main Street	Commercial building	1924	Structure of Merit
4049-4053 Main Street	Commercial building	1909	Structure of Merit (evaluated in 2007 as no longer meeting Structure of Merit criteria)
4050 Main Street	County Courthouse	1904	Landmark

Since 1985, considerable development has occurred within and adjacent to the southern boundaries of the District (Figure 11). There are four multi-story buildings in the immediate vicinity that are all visible from Main Street and the Courthouse: a parking garage at the southwest corner of 10th and Orange Streets, an office building on Orange Street between 9th and 10th streets, the Robert Presley Detention Center on Orange Street behind the Courthouse, and a court building between Main and Orange Streets south of the Courthouse. In addition, there are large modern buildings on the west side of Main Street between 9th Street and Mission Inn Avenue. All of this development has weakened the original boundaries and cohesion of the District.

To reduce the number of modern intrusions and strengthen the cohesiveness of the District, the boundaries should be shifted to the northeast side of 9th Street, with the exception of the building at 3506-3544 10th Street across from the Post Office parking lot (Figure 12). This would remove eight contributing buildings from the District (Table C). These buildings would retain their current designations as Structures of Merit or Landmarks and would remain historical resources for the purposes of CEQA.



Figure 11 – Aerial image showing the project vicinity and the four multi-story buildings near the Courthouse. (Source: Google 2016)



SIGNIFICANCE EVALUATION

Based on the research results discussed above, the following sections present the historical significance evaluation to the City and the conclusion on whether it qualifies as a "historical resource" as defined by CEQA.

DEFINITIONS

CEQA (PRC Chapter 2.6, Section 21083.2 and CCR Title 145, Chapter 3, Article 5, Section 15064.5) calls for the evaluation and recordation of historical resources. The criteria for determining the significance of impacts to historical resources are based on Section 15064.5 of the CEQA Guidelines and Guidelines for the Nomination of Properties to the California Register. Properties eligible for listing in the California Register and subject to review under CEQA are those meeting the criteria for listing in the California Register, National Register, or designation under a local ordinance.

National Register of Historic Places

A cultural resource is evaluated for eligibility for listing in the National Register according to four criteria. These criteria generally require that the resource be 50 years of age or older and significant at the local, state, or national level according to one or more of the following:

- A. It is associated with events that have made a significant contribution to the broad patterns of local or regional history;
- B. It is associated with the lives of persons significant in our past;
- C. It embodies the distinctive characteristics of a type, period, region, or method of construction, or represents the work of an important creative individual, or possesses high artistic values, or that represent a significant and distinguishable entity whose components lack individual distinction; and/or
- D. It has yielded, or has the potential to yield, information important to the prehistory or history of the local area, California, or the nation.

Properties that are not 50 years of age or older must have "exceptional significance" in accordance with National Register Criteria Considerations. The National Register also requires that a resource possess integrity, which is defined as "the ability of a property to convey its significance." The aspects of integrity are location, design, setting, materials, workmanship, feeling, and association. To determine which of these factors are most important will depend on the particular National Register criterion under which the resource is considered eligible for listing.

California Register of Historical Resources

The California Register criteria are based on National Register criteria. For a property to be eligible for inclusion in the California Register, one or more of the following criteria must be met:

- 1. It is associated with the events that have made a significant contribution to the broad patterns of local or regional history, or the cultural heritage of California or the United States;
- 2. It is associated with the lives of persons important to local, California, or national history;
- 3. It embodies the distinctive characteristics of a type, period, region, or method or construction, or represents the work of a master, or possesses high artistic values; and/or
- 4. It has yielded, or has the potential to yield, information important to the prehistory or history of the local area, California, or the Nation.

In addition to meeting one or more of the above criteria, the California Register requires that sufficient time has passed since a resource's period of significance to "obtain a scholarly perspective on the events or individuals associated with the resource." Fifty years is used as a general estimate of time needed to develop the perspective to understand the resource's significance (CCR 4852 [d][2]).

The California Register also requires that a resource possess integrity, which is defined as "the authenticity of an historical resource's physical identity evidenced by the survival of characteristics that existed during the resource's period of significance" (California Office of Historic Preservation 1999:2). To retain integrity, a resource should have its original location, design, setting, materials, workmanship, feeling, and association. Which of these factors is most important depends on the particular criterion under which the resource is considered eligible for listing (California Office of Historic Preservation 1999).

City of Riverside

The City's Cultural Resources Ordinance provides designation criteria for "landmarks," "structures of merit," and "Historic Districts", the criteria for which are outlined in Riverside Municipal Code (RMC) §20.50.010. A cultural resource may be determined eligible to be a contributor to a historic district and/or also be individually designated as a Landmark or Structure of Merit.

According to Section 20.50.010(U), "Landmark means any Improvement or Natural Feature that is an exceptional example of a historical, archaeological, cultural, architectural, community, aesthetic or artistic heritage of the City, retains a high degree of integrity, and meets one or more of the following criteria:

- 1. Exemplifies or reflects special elements of the City's cultural, social, economic, political, aesthetic, engineering, architectural, or natural history;
- 2. Is identified with persons or events significant in local, state or national history;
- 3. Embodies distinctive characteristics of a style, type, period or method of construction, or is a valuable example of the use of indigenous materials or craftsmanship;

- 4. Represents the work of a notable builder, designer, or architect, or important creative individual;
- 5. Embodies elements that possess high artistic values or represents a significant structural or architectural achievement or innovation;
- 6. Reflects significant geographical patterns, including those associated with different eras of settlement and growth, particular transportation modes, or distinctive examples of park or community planning, or cultural landscape;
- 7. Is one of the last remaining examples in the City, region, State, or nation possessing distinguishing characteristics of an architectural or historical type or specimen; or
- 8. Has yielded or may be likely to yield, information important in history or prehistory.

An Improvement or Natural Feature meeting one or more of the above criteria, yet not having the high degree of integrity to qualify as a Landmark, may qualify as a Structure or Resource of Merit.

According to Section 20.50.010(FF), a **Structure of Merit** means any Improvement or Natural Feature which contributes to the broader understanding of the historical, archaeological, cultural, architectural, community, aesthetic or artistic heritage of the City, retains sufficient integrity, and:

- 1. Has a unique location or singular physical characteristics or is a view or vista representing an established and familiar visual feature of a neighborhood community or of the City
- 2. Is an example of a type of building which was once common but is now rare in its neighborhood, community or area;
- 3. Is connected with a business or use which was once common but is now rare;
- 4. A Cultural Resource that could be eligible under Landmark Criteria no longer exhibiting a high level of integrity, however, retaining sufficient integrity to convey significance under one or more of the Landmark Criteria;
- 5. Has yielded or may be likely to yield, information important in history or prehistory; or
- 6. An improvement or resource that no longer exhibits the high degree of integrity sufficient for Landmark designation, yet still retains sufficient integrity under one or more of the Landmark criteria to convey cultural resource significance as a Structure or Resource of Merit.

EVALUATION

In summary, the building at 4049-4053 Main Street was designed by noteworthy local architect Seeley Pillar and constructed by the locally significant Cresmer Manufacturing Company in 1909 for owner Fred H. Freeman. However, it has been completely altered from its original style and no longer reflects its original design or workmanship. It was remodeled circa 1930 in a modest and utilitarian

interpretation of the Art Deco style. It was probably remodeled for Safeway grocery company, which occupied the building from 1929-1937 and operated two other modest Art Deco groceries in Riverside. As discussed above, none of the owners/occupants during the historic period appear to be important in history.

The building is evaluated below for historical significance under the criteria for listing in the National Register and California Register and for designation under the City's ordinance as either a Landmark or Structure of Merit. Because the National Register, California Register, and the local Landmark criteria are so similar, the evaluations for them have been combined.

National Register (NR), California Register (CR), and Local Landmark

Under NR-A, CR-1, Landmark 1 and 6, this small commercial building does not appear to be associated with any important events in history, including early commercial development in Riverside. By 1909 when this modest building was constructed, much of the downtown area and more than half of the subject block was already developed with commercial uses.

Under NR-B, CR-2, and Landmark 2, as discussed in detail earlier in this report, research did not identify any persons important in history associated with this building. For most of the historic period it was operated as a mortuary, a grocery store, a meat market, or a radio-related enterprise.

Under NR-C, CR-3, and Landmark 3, 4, 5, and 7, this building is not representative of the work of a master and does not possess high artistic values. It is a common type (small commercial building) and there does not appear to be anything unique about the method of construction (brick) or its style. The building was designed by noteworthy local architect Seeley Pillar and constructed by the locally significant Cresmer Manufacturing Company. However, around 1930 it was remodeled in a modest interpretation of the Art Deco style by unknown persons. This remodeling removed the original decorative detailing including the faux stone veneer, wood framed storefront windows, and a galvanized iron cornice on the front elevation. Therefore, it is no longer representative of the work of Pillar or Cresmer. As discussed earlier, this is not a rare example of the Art Deco style in Riverside and its few Art Deco elements are modest. Neither the workmanship nor the artistic design rises to a level beyond the ordinary.

Under NR-D, CR-4, and Landmark 8, the building does not have the potential to yield important information in prehistory or history as it utilizes well-known materials and construction methods that are typical of the period.

Structure of Merit (SM)

Under SM-1, while this building is likely familiar to many people who do business in the immediate vicinity on a regular basis, it does not have a unique location or a singular physical characteristic representing an established and familiar visual feature of a neighborhood, community, or of the City.

Under SM-2, this small commercial building is an example of a common type that is not rare in the immediate vicinity or the City as a whole.

Under SM-3, as previously discussed the primary businesses that operated out of this building during the historic period were a mortuary, a grocery store, a meat market, and radio related businesses. None of these are unique or rare businesses.

Under SM-4 and 6, lack of integrity is not the only reason this building does not qualify under any of the Landmark criteria. It is an ordinary example of a small commercial building with Art Deco influences and its design and workmanship would not rise above the ordinary even if it retained higher integrity.

Under SM-5, the building does not have the potential to yield important information in prehistory or history as it utilizes well-known materials and construction methods that are typical of the period.

Conclusion

The building is not eligible for listing in the National or California registers under any criteria because it no longer retains its historic integrity. The architect or builder responsible for the 1930 remodel is unknown, and the building is not a definitive or unique example of the Art Deco style. Because of its altered condition, lack of architectural detailing, and the fact that it no longer reflects the original Seeley Pillar design, this building does not appear to meet any of the criteria for local designation and no longer contributes to the Mission Inn Historic District.

.

IMPACTS ASSESSMENT

As a result of this study the building at 4049-4053 Main Street has been evaluated as ineligible for listing in the National Register and California Register and has been determined not to meet the local criteria for designation as either a Landmark or a Structure of Merit. Therefore, LSA recommends that the City initiate the dedesignation process for this building pursuant to Section 20.20.100 (Dedesignation) and illustrated in Section 20.20.120 (Designation Process in Flow Chart Form). If the City chooses to dedesignate this resource, it will no longer be a contributor to the Mission Inn Historic District or a historical resource under CEQA and will require no further consideration for purposes of this project.

If the City does not pursue dedesignation, the building will remain a historical resource for purposes of CEQA. Section 15064.5(b) of the CEQA Guidelines provides that "[s]ubstantial adverse change in the significance of an historical resource means physical demolition, destruction, relocation, or alteration of the resource or its immediate surroundings such that the significance of an historical resource would be materially impaired." Material impairment occurs when a project alters or demolishes in an adverse manner "those physical characteristics of an historical resource that convey its historical significance and that justify its inclusion in, or eligibility for, inclusion in" in a state or local historic registry. Therefore, if not dedesignated, demolition of this building would result in a substantial adverse change in the significance of the resource and could not be mitigated to a level that is less than significant. To address this, either the project would need to be revised to preserve the building in a manner that does not diminish its significance or a focused Environmental Impact Report (EIR) would likely be required to consider project alternatives and, if necessary, make a finding of overriding considerations to allow the demolition.

In addition, to the building at 4049-4053 Main Street, the proposed project has the potential to impact the Mission Inn Historic District and three adjacent historical resources located at 4001 Main Street, 4015-4023 Main Street, and 4050 Main Street (Figures 13-15). Potential project impacts to those resources are discussed below.



Figure 13 – View southeast from the intersection of 10th and Main streets showing 4001 Main Street on the right side of the photograph and the Courthouse partially visible on the left side. (Source: Google April 2015).



Figure 14 – 4015-4023 and 4001 Main Street. View to the northwest. (Source: Google April 2015)



Figure 15 – County Courthouse, 4050 Main Street. View to the southeast. (Source: Google April 2015).

DESCRIPTION OF PROPOSED PROJECT

The proposed project involves the demolition of the building at 4049-4053 Main Street and the closure of Main Street between 10th and 11th streets to facilitate construction of an open air venue that provides a variety of food options and open space. Although detailed project plans are not available, the City has indicated that the primary changes to the Project Area, aside from demolition of the building, will be resurfacing of the Project Area with pedestrian-friendly paving and installation of landscaping in the form of tree wells and/or large potted plants.

IMPACTS ASSESSMENT

The SOIS for the Treatment of Historic Properties are typically used to analyze project impacts. Projects that meet the SOIS are considered to be mitigated to a level that is less than significant. The SOIS are divided into four categories: preservation, restoration, rehabilitation, and reconstruction. In this case, application of the Standards for Rehabilitation is most appropriate.

Standards for Rehabilitation

1. A property shall be used for its historic purpose or be placed in a new use that requires minimal change to the defining characteristics of the building and its site and environment.

The project is in compliance with this Standard.

4001, 4015-4023, and 4050 Main Street. No changes to the uses of these buildings are proposed as part of this project. Limiting Main Street between 10th and 11th streets to non-motorized traffic will not result in significant changes to the defining characteristics of the buildings or their site/environment.

Mission Inn Historic District. The Mission Inn Historic District is characterized by commercial and civic uses in a suburban environment with a grid circulation pattern, including a pedestrian mall on Main Street between 6th and 10th streets (1966-67). The conversion of Main Street between 10th and 11th Streets to a pedestrian mall and the conversion of the parking area to an open air venue will not be out of character for the district or diminish its ability to convey its significance in any way.

2. The historic character of a property shall be retained and preserved. The removal of historic materials or alteration of features and spaces that characterize a property shall be avoided.

With the recommended mitigation measures discussed below, the project is in compliance with this Standard.

4001 and 4050 Main Street. No changes to the buildings are proposed. The historic-character and materials of the buildings will be retained and preserved.

4015-4023 Main Street. The demolition of the building at 4049-4053 Main Street will include the removal of a horizontal beam with three vertical supports. This structure is coated in modern stucco and spans the parking lot between the buildings at 4049-4053 and 4015-4023 Main Street. The structure does not appear to be attached directly to the building wall of 4015-4023 Main Street, but rather to a remnant wall from a previously demolished building. It is unclear whether this remnant wall will remain, but either way there is a possibility that removal of the horizontal structure and vertical supports could result in damage to the southwest exterior wall of the 4015-4023 Main Street building.

Recommended Mitigation Measure: All reasonable care shall be taken to preserve and protect the exterior of the building at 4015-4023 Main Street during removal of the adjacent structure. Any damage to the exterior of the building at 4015-4023 Main Street shall be repaired in a historically appropriate manner that matches the original wall in texture, materials, and colors.

Mission Inn Historic District. Conversion of this segment of Main Street to a pedestrian mall and the parking area to an open air venue will not remove any historic materials since those areas

consist of modern paving. There is no indication that the historic-period features within the current right-of-way will be removed or altered, however, the conceptual nature of the project makes this assumption somewhat uncertain. Therefore, to ensure that these features are protected in place the following mitigation measure is recommended.

Recommended Mitigation Measure: Existing historic-period streetlights, street trees, curbs, and sidewalks within the existing right-of-way shall be protected and preserved in place. The existing curb, parkway, and sidewalk configuration adjacent to the courthouse (4050 Main Street) will be preserved and protected in place.

3. Each property shall be recognized as a physical record of its time, place, and use. Changes that create a false sense of historical development, such as adding conjectural features or architectural elements from other buildings, shall not be undertaken.

The project is in compliance with this Standard.

- **4001, 4015-4023, and 4050 Main Street and Mission Inn Historic District.** The project does not propose any conjectural features or any elements that would create a false sense of historical development.
- 4. Most properties change over time; those changes that have acquired historic significance in their own right shall be retained and preserved.

The project is in compliance with this Standard.

4001, 4015-4023, and 4050 Main Street. No alterations to the buildings or their character-defining features are proposed.

Mission Inn Historic District. Within the Project Area, there are no changes that have gained significance since the district was designated in 1985.

5. Distinctive features, finishes, and construction techniques or examples of craftsmanship that characterize a property shall be preserved.

With the recommended mitigation measure for 4015-4023 Main Street (refer to Standard 2 above), the project is in compliance with this Standard.

4001 and 4050 Main Street. No changes to the buildings are proposed. The character-defining features will be retained and preserved.

4015-4023 Main Street. As discussed above (Standard 2), the demolition of the building at 4049-4053 Main Street will include the removal of a horizontal beam with three vertical supports. This has the potential to damage the exterior wall of the building at 4015-4023 Main Street. The mitigation measure recommended above should adequately address this concern.

Mission Inn Historic District. Conversion of this segment of Main Street to a pedestrian mall and the parking area to an open air venue will not remove any distinctive features, finishes, or examples of craftsmanship that characterize the district. The only finish proposed to be removed is the parking lot and street paving, which is all modern.

6. Deteriorated historic features shall be repaired rather than replaced. Where the severity of deterioration requires replacement of a distinctive feature, the new feature shall match the old in design, color, texture, and other visual qualities and, where possible, materials. Replacement of missing features shall be substantiated by documentary, physical, or pictorial evidence.

With the recommended mitigation measure, the project is in compliance with this Standard.

4001, 4015-4023, and 4050 Main Street and Mission Inn Historic District. No deteriorated historic-period features were observed within the Project Area during the field survey. However, to ensure compliance with this Standard, the following mitigation measure is recommended.

Recommended Mitigation Measure. Any deteriorated historic features shall be repaired rather than replaced. Where the severity of deterioration requires replacement of a character-defining feature, the new feature shall match the old in design, color, texture, and other visual qualities and, where possible, materials. Replacement of missing features shall be substantiated by documentary, physical, or pictorial evidence.

7. Chemical or physical treatments, such as sandblasting, that cause damage to historic materials shall not be used. The surface cleaning of structures, if appropriate, shall be undertaken using the gentlest means possible.

With the recommended mitigation measure, the project is in compliance with this Standard.

4001and 4050 Main Street and Mission Inn Historic District. No changes are proposed to either of these buildings.

4015-4023 Main Street. There is no indication that chemical or physical treatments are proposed for this building. However, as discussed above, it is possible that the remnant wall that abuts this building may be removed. In that case, repairs and/or surface cleaning may be needed as part of the repair process for this exterior wall. To ensure compliance with this Standard, the following mitigation measure is recommended:

Recommended Mitigation Measure. No chemical or physical treatments, such as sandblasting, that cause damage to historic materials will be used. The surface cleaning of structures, if appropriate, shall be undertaken using the gentlest means possible subject to approval by qualified City staff or consultant.

8. Significant archeological resources affected by a project shall be protected and preserved. If such resources must be disturbed, mitigation measures shall be undertaken.

With the recommended mitigation measure, the project is in compliance with this Standard.

- **4001, 4015-4023, and 4050 Main Street and Mission Inn Historic District.** No significant archaeological resources were identified within the Project Area. However, the background research noted the presence of several cultural resources that have been documented within one block of the Project Area. Although the Project Area has been severely disturbed by development, the proximity of cultural resources indicates a high sensitivity for subsurface archaeological resources. Therefore, the following mitigation measure is recommended:
- 1. **Recommended Mitigation Measure**. All earth-disturbing activity within the Project Area will be monitored by a qualified archaeologist. In the event archaeological resources are identified during earthmoving activities, further work in the area should be halted until the nature and significance of the find can be assessed by a qualified archaeologist.
- 9. New additions, exterior alterations, or related new construction shall not destroy historic materials that characterize the property. The new work shall be differentiated from the old and shall be compatible with the massing, size, scale, and architectural features to protect the historic integrity of the property and its environment.

With the recommended mitigation measures discussed above (refer to Standard 2), the project is in compliance with this Standard.

4001, 4015-4023, and 4050 Main Street. No new construction associated with these buildings is proposed. There will be no additions or alterations to them.

Mission Inn Historic District. As previously discussed, with the recommended mitigation measures the project is not anticipated to destroy any historic materials that characterize the historic district. The new construction, which essentially consists of resurfacing with pedestrian-friendly paving and installation of landscaping in the form of tree wells and/or large potted plants, will be differentiated from the old and have a pedestrian scale that will be compatible with the district.

10. New additions and adjacent or related new construction shall be undertaken in such a manner that if removed in the future, the essential form and integrity of the historic property and its environment would be unimpaired.

The project is in compliance with this Standard.

4001, 4015-4023, and 4050 Main Street. No new construction associated with these buildings is proposed. There will be no additions or alterations to them.

Mission Inn Historic District. The proposed new construction, namely the conversion of Main Street to a pedestrian mall, does not involve any changes to the essential form and integrity of the historic-period circulation pattern. The improvements could be removed in the future to facilitate vehicular traffic and parking if needed.

In summary, the project as proposed is in compliance with Standards 1, 3, 4, and 10 and, with the addition of recommended mitigation measures, is also in compliance with Standards 2 and 5-9. The project will not result in any substantial adverse changes to any historical resources within or adjacent to the Project Area.

RECOMMENDATIONS

As a result of this study, LSA recommends that the proposed project, subject to the recommended mitigation measures listed below, will not result in any substantial adverse changes to the significance of the Mission Inn Historic District or the three historical resources (4001, 4015-4023, and 4050 Main Street) adjacent to the Project Area. In addition, LSA recommends that the building at 4049-4053 Main Street does not appear to meet the criteria for listing in the National Register or California Register and no longer appears to meet the local criteria for designation as a Structure of Merit and should be dedesignated pursuant to the process outlined in Section 20.20.100 (Dedesignation) and illustrated in Section 20.20.120 (Designation Process in Flow Chart Form). If the building is dedesignated, it will no longer be a contributor to the Mission Inn Historic District or a historical resource for purposes of CEQA and the City may then make a finding of *No Impact* with regard to this building.

In addition, LSA recommends that the Mission Inn Historic District boundary be shifted to the northeast side of 9th Street with the exception of the property at 3506-344 9th Street across from the Post Office parking lot (Figure 12). This adjustment would remove large modern development from the District, as well as eight contributing properties all of which are individually designated (Table).

Recommended Mitigation Measures

- 1. Prior to issuance of a demolition permit, the City shall dedesignate the building at 4049-4053 Main Street.
- 2. Project plans shall include the following notes:
 - a. All reasonable care shall be taken to preserve and protect the exterior of the building at 4015-4023 Main Street during removal of the adjacent structure. Any damage to the exterior of the building at 4015-4023 Main Street shall be repaired in a historically appropriate manner that matches the original wall in texture, materials, and colors, subject to approval by the City's Historic Preservation Officer, her representative, or other qualified professional.
 - b. Existing historic-period streetlights, street trees, curbs, and sidewalks within the existing right-of-way shall be protected and preserved in place. The existing curb, parkway, and sidewalk configuration adjacent to the Courthouse (4050 Main Street) will be preserved and protected in place.
 - c. Any deteriorated historic features shall be repaired rather than replaced. Where the severity of deterioration requires replacement of a character-defining feature, the new feature shall match the old in design, color, texture, and other visual qualities and, where possible, materials and approved by the City's Historic Preservation Officer, her representative, or other qualified professional. Replacement of missing features shall be substantiated by documentary, physical, or pictorial evidence.

- d. No chemical or physical treatments, such as sandblasting, that cause damage to historic materials will be used. The surface cleaning of structures, if appropriate, shall be undertaken using the gentlest means possible subject to approval by the City's Historic Preservation Officer, her representative, or other qualified professional.
- 3. All earth-disturbing activity within the Project Area will be monitored by a qualified archaeologist. In the event archaeological resources are identified during earthmoving activities, further work in the area should be halted until the nature and significance of the find can be assessed by a qualified archaeologist.

Recommended Standard Conditions

1. If human remains are encountered, State Health and Safety Code Section 7050.5 states that no further disturbance shall occur until the County Coroner has made a determination of origin and disposition pursuant to PRC Section 5097.98. The County Coroner must be notified of the find immediately. If the remains are determined to be prehistoric, the Coroner will notify the NAHC, which will determine and notify an MLD. With the permission of the landowner or his/her authorized representative, the MLD may inspect the site of the discovery. The MLD shall complete the inspection within 48 hours of notification by the NAHC. The MLD may recommend scientific removal and nondestructive analysis of human remains and items associated with Native American burials.

Other Recommendation

1. The Mission Inn Historic District boundary should be shifted to the northeast side of 9th Street with the exception of the property at 3506-344 9th Street across from the Post Office parking lot. The eight contributing properties that would be removed from the District would retain their current designations as Landmarks or Structures of Merit.

REFERENCES

Sources Cited

Ancestry.com

Var. A variety of records were accessed online in early 2016 at: http://home.ancestry.com/. These include city directories, voter registration records, and United States Census Data.

Brown, John Jr. and James Boyd

1922 History of San Bernardino and Riverside Counties. Chicago: The Eastern Historical Association.

City Directories

1909-1960 On file, Riverside Public Library Local History Resource Center.

City of Riverside

- 1887 C. J. Gillis Resubdivision of Block 10 Range 7. On file at the City of Riverside Public Works Department and accessed online in 2016 at: http://wam.riversideca.gov/PWSurvey/tractmaps/MB005p071SB.pdf
- Building permit for 4049-4053 Main Street. Accessed online in January and February 2016 at: http://aquarius.riversideca.gov/permits/Browse.aspx?dbid=1
- Building permit for 4049-4053 Main Street. Accessed online in January and February 2016 at: http://aquarius.riversideca.gov/permits/Browse.aspx?dbid=1

Cultural Heritage Board

Minutes from the Cultural Heritage Board meeting on November 20, 1985. On file at the City of Riverside, Planning Division.

Heck, Eugene

1999 Building Specifications Collection for S. L. Pillar, Architect. On file at the Local History Resource Center, Riverside Public Library Main Branch and Riverside Metropolitan Museum archive.

Kidney, Walter C.

1974 The Architecture of Choice: Eclecticism in America 1880-1930. New York: George Brazillier.

Patterson, Tom.

1996 *A Colony for California: Riverside's First Hundred Years*, second edition. The Museum Press of the Riverside Museum Associates, Riverside, California, 1996.

Pillar Collection

Building specifications. Copy No. 165 for Store Building for Fred H. Freeman located between 10th and 11th on Main Street. On file at the Riverside Metropolitan Museum archive.

Robinson, W. W.

1948 Land in California: The Story of Mission Lands, Ranchos, Squatters, Mining Claims, Railroad Grants, Land Scrip, Homesteads. Los Angeles: University of California Press.

Sanborn Fire Insurance Maps

1887, 1885, and 1951 Insurance Maps of Riverside, California, Sanborn Map Company, New York. Accessed online in early 2016 via the Los Angeles Public Library at: http://www.lapl.org/collections-resources/research-and-homework

Sorrell, Tanya and

2007 Cultural Resources Assessment for the 4001, 4015-23, and 4049-53 Main Street. Prepared by LSA Associates, Inc. for Webb and Associates. On file at the City of Riverside Planning Division.

Whiffen and Koeper

1990 American Architecture, Volume 2: 1860-1976. Cambridge: MIT Press, 1990. Second Edition.

Other Sources Used

City of Riverside

n.d. Riverside County Historic Resources Database. Accessed in March and April 2016 online at: http://olmsted.riversideca.gov/historic/

Historicaerials.com

- Var Accessed online in January through April 2016 online at: http://www.historicaerials.com/ United States Geologic Survey
- 1967 Riverside West, California. 7.5-minute topographic quadrangle map, photorevised 1980.

APPENDIX A

NON-RESIDENTIAL BUILDINGS IN RIVERSIDE BY PILLAR

Non-Residential Buildings in Riverside by Pillar

Date	Location	Description	Owner	Comments		
1909	1053 Main Street (now	One-story brick store	Fred H. Freeman	In project area		
	4053 Main Street)	building		Extant/altered		
1910	Boyd Block, 773-789	Alterations,	E. R. Skelley			
	Main Street	remodeling, additions				
1907	863 Main Street	Excavations,	Unknown			
		alterations, additions				
1915	South side of 8 th Street	Remodel two-story	C. H. Lewis			
	between Main and	brick building,				
	Market	Packard Block				
1914	Corner of 8 th and Lime	One-story garage	Fred H. Freeman			
		(possibly Riverside				
		Motor Co.)				
1911	South side of 8 th	Remodeling and new	W. A. Burrows			
	between Main and	store front of brick				
	Orange	building				
1910	North side of 6 th Street	One-story brick office	F. E. Abbot			
	between Main and	building				
	Market					
1911	6 th Street between Main	One-story brick office	F. E. Abbot			
	and Market	building				
1910	West side of Main Street	Tea Store and Griffin	W. A. Burrows			
		Buildings, alterations,				
		etc.				
1911	855 and 859 Main Street	New store front and	S. A. White			
	between 8 th and 9th	remodeling				
1911	North side of 8 th Street	Van De Grift	J. Van De Grift			
	between Orange and	Building remodel,				
1001	Lemon	erection of store				
1906	SW corner of 11 th and	Sylvan Terrace, a	C. H. Lewis			
	Lemon	series of two-story				
1011	1 1	buildings	XXX A D			
1911	Arlington Place	One-story brick store	W. A. Burrows			
1010	GE COth 1	building	TTI D: :1			
1910	SE corner of 9 th and	One-story brick store	The Riverside			
	Mulberry	building	Dairy			
	8 th and Park	United Brethren	The United			
1000	Oth and I amazin	Church Three storm briefs	Brethren	Compagnet		
1909	8 th and Lemon	Three-story brick	Fred H. Freeman	Same owner as		
		department store	and S. S.	building in the project area.		
1909	South side of 8 th	building Crassont Puilding	Patterson Frad H. Fragman	Same owner as		
1909	between Lemon and	Crescent Building, two-story brick	Fred H. Freeman and S. S.	building in the		
	Lime	garage and office	Patterson	project area.		
1912	South side of 8 th Street	Remodeling of	R. J. Nelson	project area.		
1714	South side of a Street	Kemodening of	IX. J. INCISOII			

Date	Location	Description	Owner	Comments
	between Lemon and	second story of brick		
	Lime	building		
1909	East side of Main Street	One-story garage	Misters Young	
	between 4 th and 5 th	building	and Kellam	
	Evans Athletic Park	Grand Stand		
1906	Arlington	One-story cottage	County of	
		addition to Riverside	Riverside	
		County Hospital		
1904	13 th between tracks of	Pachappa Packing	Pachappa Orange	
	Southern Pacific and	House addition	Growers	
	Santa Fe		Association	
1910	West side of Main Street	Remodeling,	Felix Marshall	
	between 9 th and 10 th	additions in two brick		
		buildings		
1908	SE corner 12 th and	Manual Training	Riverside School	
	Chestnut	School building	District	
		One-story frame out	Arlington School	
		buildings	District	
1908	4 th Street between Cedar	Four-room assembly	Riverside School	
	and Pine	hall building	District	
1912	West side of Main Street	Alterations on the	F. O. Adler	Property adjacent
	between 10 th and 11 th	Airdome Theater		to project area.
1911	West side of Main Street	Additions and	F. O. Adler	Property adjacent
	between 10 th and 11 th	alterations on the		to project area.
		Airdome Theater		
	West side of Main Street	Auditorium Airdome		Property adjacent
	between 10 th and 11 th	Theater		to project area.
				Based on Sanborn
				maps and Pillar
				Collection
				information, it
				was built between
				1901 and 1908
				and existed at
				least until 1951
				when it was a
				bowling alley.
1911	West side of Main Street	One-story brick	F. O. Adler	Property adjacent
	between 10 th and 11 th	Airdome Theater		to project area.
		building		

APPENDIX B

DEPARTMENT OF PARKS AND RECREATION (DPR) 523 FORMS

State of California - The Resources Agency
DEPARTMENT OF PARKS AND RECREATION

$\boldsymbol{\Gamma}$	M	TIN	Ш	ΙΛΊ	NI C		EET
v	ZIN		νu	ואי	1 1 2	71 IL	

Primary #	
HRI#	
Trinomial	

Page	1	of	1	*Resource Name or #:	Assigned by recorder)	4049-4053 M	lain Stree	t		
*Record	ded by	_ <u>L</u>	SA Associates, Inc.	*Date	April 2016	Continu	uation	Χ	Update	

In 1985 the City designated the City Center Historic District (renamed Mission Inn Historic District in 1986). At that time, all contributing buildings were automatically designated as Structures of Merit unless they already had a higher designation. The building at 4049-4053 Main Street was one of the District contributors that was automatically designated as a Structure of Merit. In 2007, the building was evaluated as ineligible for listing in the National Register of Historic Places or the California Register of Historical Resources. It was also evaluated as no longer meeting the Structure of Merit criteria because of extensive alterations. As part of the current study, it was determined that the 2007 evaluation remains valid and it is recommended that the City dedesignate this building.

Because of its location within the Mission Inn Historic District, the previous evaluation recommended a California Historical Resources (CHR) Status Code of 6L (determined ineligible for local listing or designation through local government review process; may warrant special consideration in local planning). However, as part of the current study, it is recommended that the Mission Inn Historic District boundary be adjusted in a manner that would remove this and other properties from the District. Therefore, since the building has been evaluated as a non-contributor to the District and as ineligible for local designation and a recommendation has been made to remove the property from the Mission Inn Historic District, a CHR Status Code of 6Z (found ineligible for NR, CR, or Local designation through survey evaluation) is now recommended.



4049-4053 Main Street. View to the northwest (January 7, 2016)



4049-4053 Main Street. Rear of the building (January 7, 2016)

Related report: Cultural Resources Assessment for Chow Alley – 4049-4053 Main Street (Assessor's Parcel Numbers 215-092-005, -010, and -011), City of Riverside, Riverside County, California, April 2016. Prepared by Casey Tibbet, M.A., LSA Associates, Inc.

State of California •The Resources Agency	Primary #				
DEPARTMENT OF PARKS AND RECREATION	HRI#				
PRIMARY RECORD	Trinomial				
I KIMAKI KECOKD	NRHP Status Code 6L				
Other Listing	5				
Review Code	Reviewer	Date			
Page1 of3 *Resource Name or #: (Assigned by recorder) 4049-53 M	ain Street			
Not for	Riversid				
	ounty e and (P2b and P2c or	P2d. Location Map as necessary.)			
*b. USGS 7.5' quad Riverside West Date 1967					
c. Address 4049-4053 Main Streetd. UTM (Give more than one for large and/or linear resources	City Riverside	ZIP 92501 mN			
e. Other Locational Data: (e.g., parcel #, directions to resource APN 215-092-011		mz / mix			
This one-story retail building has been extensively altered fr faux stone veneer, wood-framed storefront windows, and a Municipal Museum archives). Eventually, the decorative detenorth and south ends of the façade with minor Art Deco det Store (City Directories). Today the building is utilitarian in apits original (1909) decorative detailing. The current façade has a rectangular massing and feature pilaster divides the façade into two storefronts, both of whawnings cover the storefronts. The south side elevation is at also attached to a building (demolished ca. 1980), it retain stucco and has an attached rear garage (built 1912), a rear of	galvanized iron cornice on the front ailing was removed and the building wailing. This may have occurred in the bearance with only a minor Art Decoil as stepped pilasters on each end of ich feature aluminum-frame glass si ached to an adjacent building, and be son decorative detail or fenestration	e elevation (Pillar papers Riverside was remodeled with pilasters at the e early 1930s for Safeway Grocery influence that reflects little, if any, of the façade. A half-length stepped torefronts (no date). Two different ecause the north side elevation was in. The rear elevation is covered in			
arch is visible adjacent to one of the doorways.	moe addition (no date), and the didin	amea deermaye. ene shek			
*P3b. Resource Attributes: (List attributes and codes) <u>HP-06 - Co</u>	mmercial building (1-3 Story)				
*P4. Resources Present: X Building Structure Object	Site District X Element of District	Other (Isolates, etc.):			
P5a. Photo or drawing (Photo required for buildings, structures, and objective property).	cts.) Ps	5b. Description of Photo:			
	*]	(View, data, accession #) View to the west, 12/07/06 Date Constructed/Age and Sources: 1931 (assessor)			
Miche		P7. Owner and Address: County of Riverside 4080 Lemon Street Riverside, CA 92501			
AUG.		P8. Recorded by: (Name, affiliation, and address): Tanya Rathbun Sorrell, M.A. LSA Associates, Inc. 1500 Iowa Avenue, Suite 200 Riverside, CA 92507			
	- Charles and the charles are	P10. Date recorded: 1/15/07 P10. Survey Type: (Describe) Intensive –CEQA Compliance			
*P11. Report citation: (Cite survey report and other sources or enter Sorrell, Tanya. Cultural Resources Assessment for the 4001, 40 and Associates, January 2007.		ed by LSA Associates, Inc. for Webb			
	X Continuation Sheet X Buildin	ng, Structure, and Object Record			
Archaeological Record District Record	Linear Feature Record Mi	lling Station Record			
Rock Art Record Artifact Record	Photograph Record Other (list	xt):			

DPR 523A (1/95)

			sources Agend		N T		Pri	mary #		
				RECREATION ON OBJECT		ORD		HRI#		
Page	of3	NRH	P Status Code	6L	*Res	ource Name o	or #: (A	Assigned by recorder)	4049-53	Main Street
B1.	Historic Nar	ne:								
B2.	Common Na	me:								
B3.	Original Use	: _	commercial			B4. Present U	J se:	commercial		
*B5.	Architectura	_	Art Deco							
*B6.		•		ate, alterations, and d rnice removed, stor			ca 193	30, storefront windo	ows/doors re	eplaced circa
*B7.	Moved?	< No	Yes	Unknown	Date:		(Original Location:		
*B8.	Related Feat	ures: Ga	age at rear (co	nstructed 1912)						
B9a.	Architect:	Seeley	Pillar			B9b. Builder:	: Cre	esmer Manufacturir	ng Company	У
*B10.	Significance	: Theme	Art Deco Arch	nitecture		Area River	rside			
	Period of Sig	nificance	ca 1930	Property Ty	pe 1 st	ory commerci	al	Applicable Crite	ria n/a	
	This buildin Manufacturi longer reflect Deco style. I other mode: The building integrity. The of the style. Seeley Pillato the Missice.	g was de ng Compo ets its orig It was pro et Art Dec is not eliq e architec Because r design, t on Inn His	esigned by not any in 1909 for a inal design or wo bably remodele to groceries in I gible for listing of tor builder responsitions of its altered of his building does toric District; ho	al or architectural conteworthy local architeworthy local architeworthy local architeworkmanship. It was ad for Safeway groce Riverside. On the National or Catonsible for the 1930 condition and lack of the solution and l	itect See man; howe remodelery compa alifornia re 0 remodel f architecet any of the s within the	ley Pillar and ever, it has be ed circa 1930 ny, who occup egisters under is unknown ar tural detailing ne criteria for le boundaries of the secondaries of the secon	d conseen cor in a moded the any cr and the and t ocal do	structed by the loc impletely altered from nodest and utilitariar e building from 1929 riteria because it no building is not a def the fact that it no loc esignation and does storic district, it warr	ally signific m its origina n interpretat 9–1938 and longer retai initive or uni nger reflect s not appear	ant Cresmer I style and no tion of the Art operated two ins its historic ique example s the original r to contribute leration in the
B11.				attributes and codes)		aavoroory iiii	paor ii	To district. (555 557)	unaction on	001).
*B12.	References:	(see co	ontinuation she	et)						
B13. *B14.	Remarks: Evaluator:	Tanya F	Rathbun Sorrell			*Date of E	Twolner	tion: 01/15/07		
ъ14.	Evaluator:	Tanyan	Katilbuli Soliteli			·Date of E	Lvaiua	tion: 01/13/07		
	(This sp	ace reserv	ed for official co	omments.)		(SI	ketch M	Continuation Sch	required.)	R

DPR 523B (1/95) *Required Information

State of California ●The Resources Agency	Primary #
DEPARTMENT OF PARKS AND RECREATION	• ———
CONTINUATION SHEET	HRI #
	Trinomial
	W. (1) 10 10 10 10 10 10 10 10 10 10 10 10 10

Page	3	of	3	*Resource Name or #: (Assigned by recorder)			4049-53 Main Street			
*Record	led by	<u>T</u>	anya Sorrell,	LSA Associates, Inc.	*Date:	01/15/07	Χ	Continuation	Update	

B10. Statement of Significance (continued):

In 1921 (the first year reverse look-up is available in Riverside City Directories), the building served as the office of J.H. Flinn, an undertaker. By 1925, the building (4053 Main Street) had become a grocery store, housing Pacific Coffee Stores, Sevaly and Williamson groceries, and J.A. Wilson meats. Safeway Stores Inc. occupied the building from 1929–1938 and, from 1939–1955, the building was Mission Meat Market. Its time as a grocery store ended in 1963, when it became Mode O'Day Women's Apparel and, from 1967–1970, housed Tiernan Office Supply. The secondary storefront (4049 Main Street) first appeared in City Directories in 1939 as H.H. Radio Equipment Company. It continued as a radio store through 1953, while also housing a donut shop (4051 Main Street). In 1963, it was Singer Sewing Machine Company and, after a period of vacancy, became International Home Furnishings through 1970.

P5a. Additional Photographs:

View to the east of rear elevation, 12/7/06



View to the west, column detail, 12/07/06

