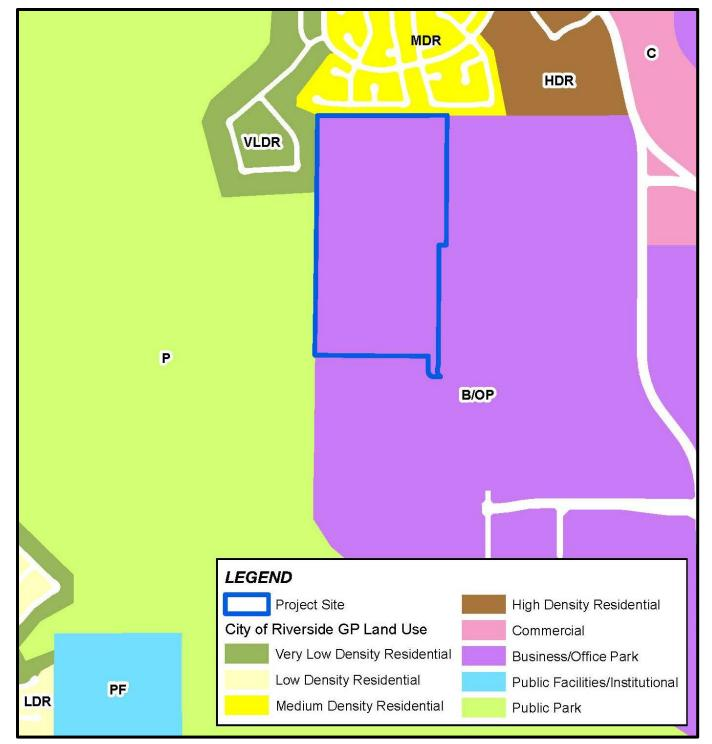


Exhibit 3 - Aerial Photo / Location





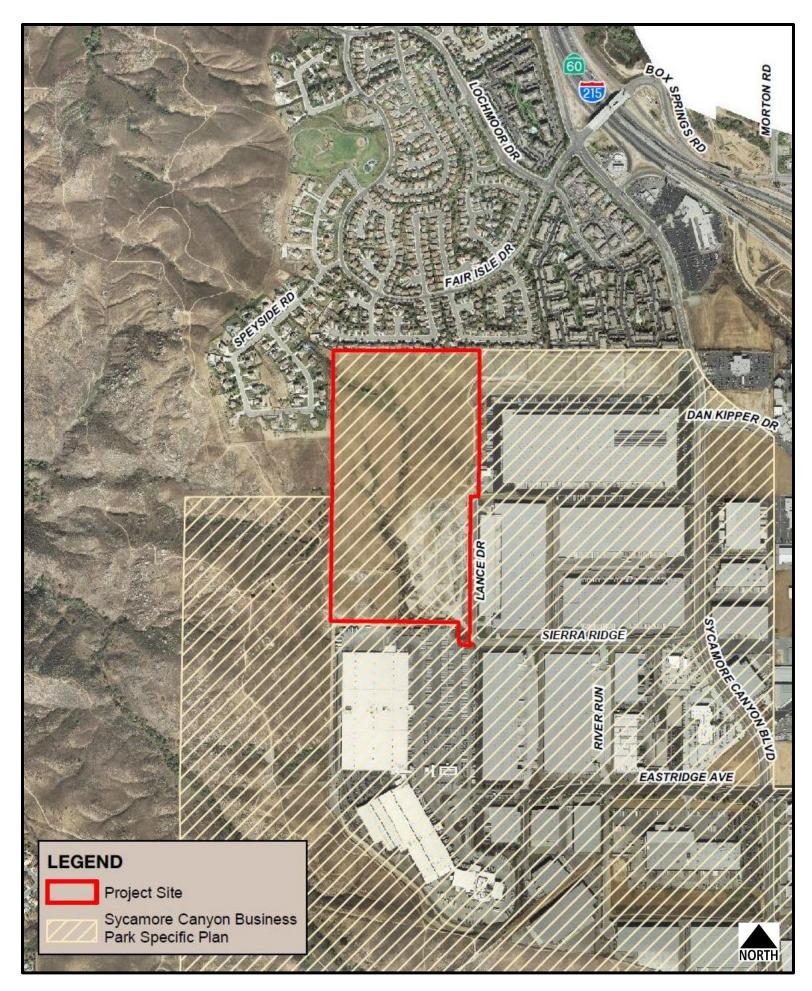
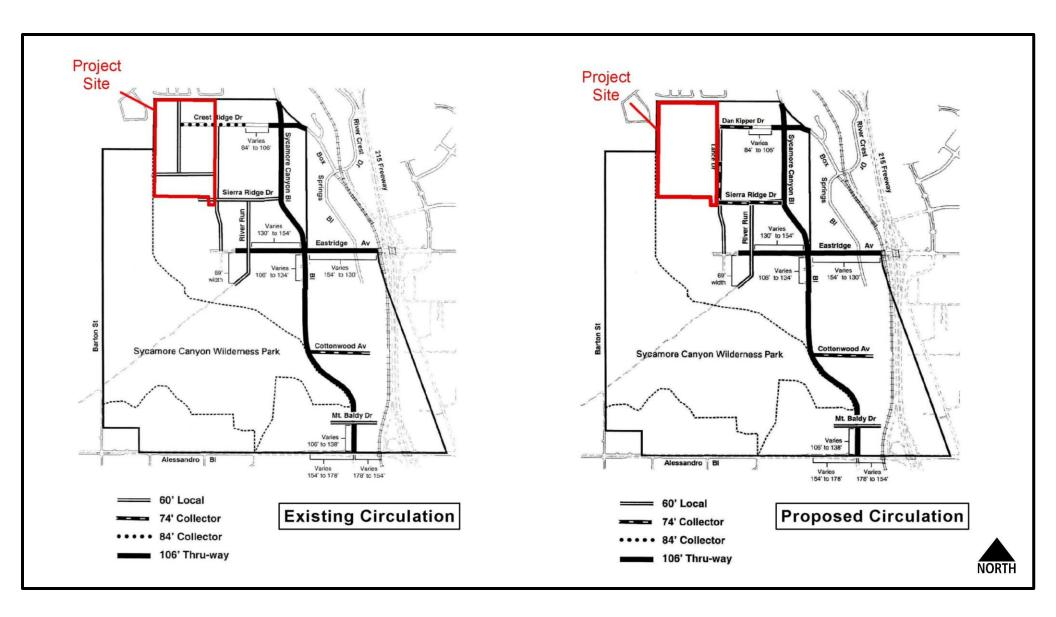
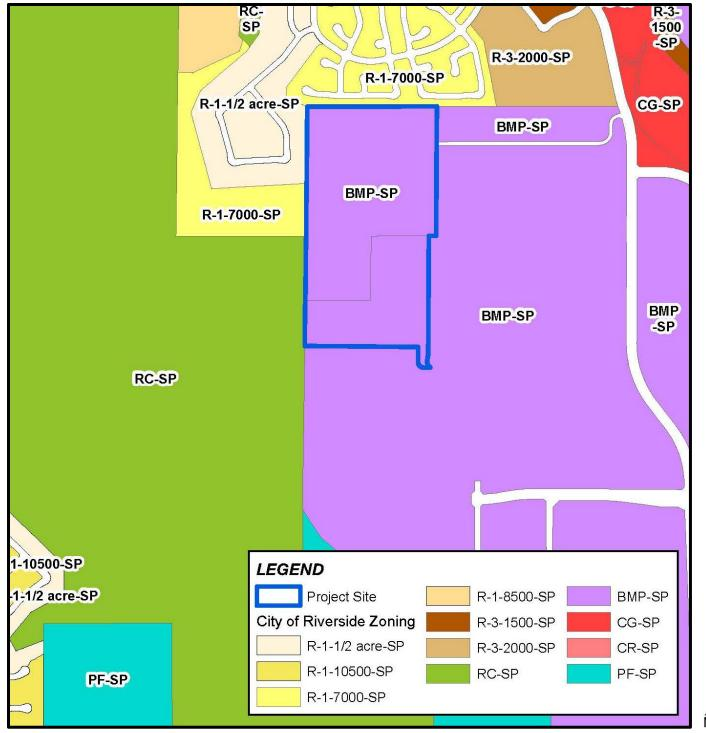


Exhibit 5 - Specific Plan Map





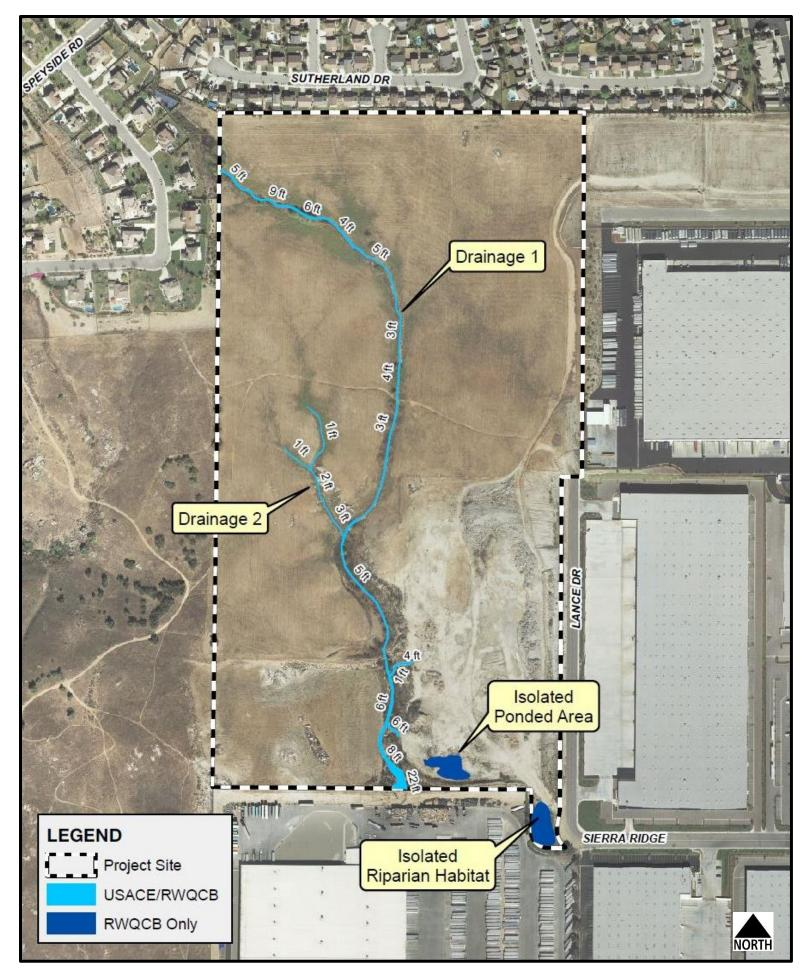


Exhibit 8 - Jurisdictional Delineation Map