From: Sharon [mailto:skasner@sbcglobal.net]

Sent: Wednesday, November 07, 2018 12:17 PM

To: Melendrez, Andy <<u>ASMelendrez@riversideca.gov</u>>; Zelinka, Al <<u>azelinka@riversideca.gov</u>>; MacArthur, Chris <<u>CMacArthur@riversideca.gov</u>>; Conder, Chuck <<u>CConder@riversideca.gov</u>>; Nicol, Colleen <<u>CNicol@riversideca.gov</u>>; Ramirez, Emilio <<u>ERamirez@riversideca.gov</u>>; Perry, Jim <<u>JPerry@riversideca.gov</u>>; Anderson, Lynn <<u>LAnderson@riversideca.gov</u>>; Gardner, Mike <<u>MGardner@riversideca.gov</u>>; Soubirous, Mike <<u>msoubirous@riversideca.gov</u>>; Bailey, Rusty <<u>RBailey@riversideca.gov</u>>; Adams, Steven <<u>SAdams@riversideca.gov</u>>; Guzman, Rafael <<u>RGuzman@riversideca.gov</u>>; Norton, Brian <<u>BNorton@riversideca.gov</u>> **Subject:** [External] Trujillo vs Warehouse

Riverside City elected officials and staff:

I am Sharon Elaine Trujillo. My father is Joseph Fernando Trujillo II My grandfather is Henry Emilio Trujillo My G-grandfather is Joseph Fernando Trujillo I My GG-grandfather is Doroteo Trujillo My GGG-grandfather is Lorenzo Trujillo Yes, that Lorenzo Trujillo!

I am the living DNA and blood of Lorenzo Trujillo. I carry his fierce spirit and his bravery. He was born August 9, 1794, 224 years ago and yet he is still here with us today. The blood, sweat, tears, and flesh of my family are in every handmade adobe brick of the Trujillo Adobe.

Please tell me if in 224 years a concrete tilt-up warehouse will have a direct descendant to plead for its life? It will be long gone, no longer useful; no longer standing due to being built on sand and silt over jello or washed away since it was built on a floodplain. A concrete warehouse has no soul, no blood, no DNA.

The city legal team has said you have to disregard the Northside Specific Plan, why? Why spend more than 2 Million Dollars of taxpayers money on a plan you are going to disregard? You do NOT have to disregard any of the topics brought before the Council. You have to vote how your constituents want you to vote - you represent the constituents. You represent the people of **Riverside. The people do not want this warehouse.**

When this development was initially presented to the Northside Improvement Association, at least five years ago, they boldly and unified stated - **NO**, we do not want this warehouse in our **neighborhood**. It should have ended there and then, but the developers choose to continue. They have provided the city with shoddy reports filled with unverifiable data, data from studies that do not represent the current situation, disregarding the community wishes, disregarding a historical landmark, and disregarding the effects the pollution will have on the Trujillo Adobe. Why would the City staff accept such reports? Why would the planning commission not question such reports?

The reasonable answer is to demand a full Environmental Impact Report be done.

On **August 12, 2015**, I asked the City Council to demand a "Vibro-Acoustic Study to determine the impact hundreds of heavy trucks on Placentia, Center and Orange Streets will have on residences and the Historic Trujillo Adobe". What was presented to you three years later - extracts from Cal

Trans manuals? No report on the Acoustic impact of exhaust, air thrust from passing trucks and pollution particulates forced directly at the Adobe materials. **No report has been done**.

I have attached the <u>National Parks Service Vibroacoustic Studies for NPS Resouce Impact</u> <u>Assessment (9/23/2014) stating automobile traffic should be no closer than 98.42 feet and heavy</u> <u>truck traffic should be no closer than 213.25 feet to the foundation of a Historic building including</u> <u>Adobe structures</u>.

And now I ask how can you compare the foundation of a modern freeway to the aged streets of the Northside? Freeways have solid graded foundations, compacted layers of various materials and are, at least, 32 inches* thick! The aged asphalt on Center street sits on whatever dirt happened to be there, a curb on one side, and is, at most, 4 inches thick. Now really, can you say the impact of heavy truck traffic is the *same* on both?

The time is now. Vote to uphold the people's appeal to stop the warehouse development. <u>Again</u>, <u>please demand a full Environmental Impact Report be done before moving forward on this matter</u>.

Our families arrived in 1842 to protect this land - one hundred and seventy-six years later - we are still here and still trying to protect it! This is rare precious untouched land. Once it is gone, it is gone forever!

Sharon Trujillo-Kasner

*https://pubs.usgs.gov/fs/ 2006/3127/2006-3127.pdf

Annotated Bibliography National Park Service	Vibroacoustic Studies for NPS Resource Impact Assessment v1.1 Internountain Natural Resources Division
Annotated Bibliography – Vibroaco	ibroacoustic Studies for NPS Resource Impact Assessment v1.1 (9/23/2014)
Summary of selected content: This collective bod settings, including National Park units and National archaeological sites. Historic buildings can include a structures can include pinnacles, caves, and the ston	Summary of selected content: This collective body of literature reflects more than 30 years of studies on the effects of vibration on cultural and natural resources in various settings, including National Park units and National Historic Landmarks. The cultural resources include historic buildings, bridges, Indian ruins, petroglyphs, and other archaeological sites. Historic buildings can include adobe structures, stone veneer frame structure, monuments, and masonry (mortar or mortar-less) structures of all sizes. Natural structures can include pinnacles, caves, and the store of which petroglyphs are formed. Where text is copied, quotes are included for attribution to the author(s).
Overall Summary of References: Vibration risk a Specifically, what are the key transfer paths (mediu an explosive air blast, a sonic boom, helicopter rotoi the ground material and the degree of soil compaction.	Overall Summary of References: Vibration risk assessments should include field inspection of receiver susceptibility as well as the input function and the transfer path. Specifically, what are the key transfer paths (medium or coupling) between the vibration source and the receiver? What is the vibration source and intensity? Is the vibration due to an explosive air blast, a sonic boom, helicopter rotor, aircraft propeller, vehicle motion, ground impact, or other shock wave? Because ground-borne vibration can vary greatly with the ground material and the degree of soil compaction, site-specific assessment of ground paths can also be very important.
Citation	Summary
 Sutherland, L.C., et al., "Sonic and Vibration Environments for Ground Facilities – A Design Manual" Wyle Laboratories Report No. WR 68-2, Submitted under NASA Contract NAS8- 11217, March 1968. 	Author Introduction: "This manual provides a comprehensive engineering guide for the evaluation of acoustic, vibration and blast environments in the design and siting of ground facilities for the launch and testing of rocket vehicles. The manual also includes related material covering dynamic loads due to sonic booms." The manual is not only usable for engineering design of major rocket testing facilities but also has "potential value in the basic engineering data, design criteria, and analytical background presented The manual may have value for lesser, and often just as important, sonic and vibration problems faced by the engineering specialist or designer."
 Whiffin, A. C. and Leonard, D. R., "A Survey of Traffic-induced Vibrations," Road Research Laboratory Report LR418, Crowthorne, England, 1971. 	Author Introduction: "This report summarizes existing knowledge of traffic-induced vibrations and attempts to assess their importance in relation to other sources of vibration affecting the environment. Information derived from field measurements is included together with existing scales for assessing intensity of vibrations in order to discuss the criteria which might be applied."
	In this survey, the recommended upper level of vibration (peak particle velocity in vertical direction) to which ruins and ancient monuments should be subjected is 2.0 mm/sec. For normal dwelling-houses with plastered walls and ceilings, there is a risk of "architectural" damage when the ground vibrations reach the level of 5 mm/s. "If the vibrations reach the level of 10-15 mm/s, people would find them unpleasant, and there would be a risk of structural damage to buildings."
Editor: G. Randy Stanley, Acoustic Specialist, NPS Intermountain Region	

ι. Υ	U.S. Environmental Protection Agency. The Effects of Sonic Boom and Similar Impulsive Noise on Structures. EPA Report No. NTID300.12, December 31, 1971.	The EPA report constitutes an early attempt to summarize "the physical nature of sonic booms, and other impulsive noises, and the parameters used to characterize booms," as understood from research conducted up to 1971. It includes "an overview of the response of structures – particularly buildings – to sonic booms and a review of the damage history observed due to supersonic overflights. The report concludes with a summary of the observed effects of impulsive noise on terrain and natural structures." The National Park Service is noted as the primary source of information for the effect of sonic booms on archaeological or natural structures, including cliff dwellings at Canyon de Chelly National Monument, an earth formation at Bryce Canyon National Park, and structures at Mesa Verde National Park.
4	Clarkson, B.L. and Mayes, W.H., "Sonic- Boom-Induced Building Structure Responses Including Damage," Journal of the Acoustical Society of America, Vol. 51, No. 2 (Part 3), 1972, pp. 742-757.	Author Abstract: "Concepts of sonic-boom pressure loading of building structures and the associated responses are reviewed, and results of pertinent theoretical and experimental research programs are summarized. The significance of sonic-boom load time histories, including waveshape effects, are illustrated with the aid of simple structural elements such as beams and plates. Also included are discussions of the significance of such other phenomena as three-dimensional loading effects, air cavity coupling, multimodal responses, and structural nonlinearities. Measured deflection, acceleration, and strain data from laboratory models and full-scale building tests are summarized, and these data are compared, where possible, with predicted values. Damage complaint and claim experience due both to controlled and uncontrolled supersonic flights over communities are summarized with particular reference to residential, commercial, and historic buildings. Sonic-boom- induced building responses are compared with those from other impulsive loadings due to natural and cultural events and from laboratory simulation tests."
ν.	Harding, S.T., King, K.W., Langer, C.J., "Near-source broad-band recording from the Yellowstone earthquake aftershock sequence of June, 1975," Abstract: 49 th Annual Meeting of the Seismological Society of America, Eastern Section, October 13-14, 1977, in Earthquake Notes, Vol. 48, No. 3, July-Sept. 1977. http://srl.geoscienceworld.org/content/48/ <u>3/7.full.pdf+html</u>	Author Text: "Three sets of broad-band (0.2 to 30 Hz) seismograph systems were used to record the ground motion from aftershocks of the June 30, 1975, Yellowstone Park earthquake. The aftershocks were located by a network consisting of five portable smoked paper recording seismographs and the broad-band instruments. Coda-length magnitudes were determined from the smoked-paper recordings at the loe Lake station, near the earthquake source, and a log number (log N) vs magnitude (M) relationship was determined (log N = A - bM) for magnitudes between 1.0 and 3.0. A similar relationship was determined for magnitudes between 2.5 and 4.5 over the same period of time at the YVR station approximately 75 km from the source area The extent to which the results are influenced by different average magnitudes and different magnitude thresholds is not known. However, an important contribution to the difference appears to be the fact that many of the larger events recorded at the greater distances appear to consist of a series of small events when recorded at close distances." Fourier velocity spectra of the aftershocks were analyzed for corner frequency with azimuth and distance.

Edited Abstract: Seismo-acoustic recordings of sonic booms were made at two sites in the Valentine Military Operations Area (MOA). This investigation was primarily directed at determining the potential for damage by sonic booms to American Indian rock shelter and petroglyph sites located within the MOA. The studies indicate that sonic booms mostly reflect off hard rock surfaces and are unlikely to cause damage to such archaeological sites. The expected motions are, at worst, 8 percent of the limits set by strict blasting codes and comparable to velocities that could be produced by local earthquakes which have occurred in the Valentine area. At these levels of motion, competent rock will be unaffected by the transmission of seismic waves. The predicted velocity levels from sonic booms are unlikely to initiate either fracture or spalling in competent rocks. However, it is possible that, in rocks where natural meteorological action has initiated these erosive mechanisms, sonic boom induced motion could accelerate the processes to some small degree.	Other Summary ¹ : "This report presents a method for launch noise-induced vibration environment forecasts for locations in major structures at the Vandenberg AFB Shuttle launch facility. Forecasts were made by coupling a model for the Shuttle rocket acoustics with observed vibrations of structures due to charge detonations over the launch mount. Vibration criteria, or levels of concern, were established for this study. Various locations were assessed for excessive vibrations according to the criteria."	Author Abstract: "The potential for damage to structures in Chaco Culture National Historical Park resulting from earthquakes, landslides, industrial blasting, road building and vehicular traffic has been investigated. The Historical Park, located in northwestern New Mexico, contains over 2,000 known archeological sites. The structures of interest date from the 11th and 12th centuries. A 2.0 mm/sec particle velocity is recommended as the upper limit for induced motions in the structures resulting from industrial blasting, road building and vehicular traffic. Minimum distances of these activities from the structures are recommended based on field recordings and analysis of the induced vibrations from these sources. Minimum distances of 1.2 km from blasting, 0.5 km from railroad traffic, 45 m from road building and 25 m from vehicular traffic are recommended based on normal blasting practices in the area, conventional rail traffic, usage of road building equipment and normal vehicular traffic patterns. Recommendations are also made for controlling vibrations from one road in the Historical Park considered to be too close to historical structures should be considered."
 Battis, J.C., "Seismo-Acoustic Effects of Sonic Booms on Archeological Sites, Valentine Military Operations Area," Air Force Geophysics Laboratory, Hanscom AFB, Report No. AFGL-TR-83-0304, Environmental Research Papers, No. 858, November 9, 1983. 	 Battis, J.C., "Vibro-Acoustic Forecasts for STS Launches at V23, Vandenberg AFB: Results Summary and the Payload Preparation Room," Air Force Geophysics Laboratory, Hanscom AFB, Report No. AFGL-TR-85-0133, Environmental Research Papers, No. 922, May 8, 1985. 	 King, K.W., et al., "Seismic and Vibration Hazard Investigations of Chaco Culture National Historical Park," USGS Open- File Report 85-529, 1985. <u>http://pubs.usgs.gov/of/1985/0529/report.p</u> <u>df</u>

Seismic Author Introduction: "This report summarizes the investigation of the levels of ground motion in the village of Paguate, New guate, Mexico, associated with contained explosions detonated near an open-pit mine adjacent to the village The objective of the project is to investigate the possibility of building damage from man-made seismic sources, the probable distribution of the induced ground motion, and the areas of high potential risk from vibration damage in the future." Author Discussion and Conclusions: "The damage survey in the village of Paguate shows an overall intensity pattern that is irregular in areal distribution and not related to distance from the Jackpile open-pit mine The seismic data analyses from the Paguate investigation show that (a) sites at greater distances from the source than many other sites in the village have largen and longer duration show that (a) sites at greater distances from the source than many other sites in the village have largen the foundations of the building at most of the site ground-motion response, (b) the buildings' structural response to the induced ground shaking is within the site-response bandwidth, (c) there is no clear evidence of differential compaction under the foundations of the building at most of the sites, (d) the vertical ground-motion attenuation function used by many investigators and mining companies (R ⁻¹⁶) is suitable for vertical ground-motion attenuation for sites on rock in the Paguate area, and (e) the peak horizontal ground motion in the Paguate area attenuates as R ^{-1.1.5} ." Specific	 Report Author Introduction and Conclusion: "As part of the Environmental Impact Statement (EIS) currently being prepared for the red for Stinson Municipal Airport in San Antonio, Texas, vibration monitoring was required to be undertaken within the San 024, Antonio Missions National Historic Park. The objective of this effort was to ascertain the extent, if any, of vibration created on various mission structures within the Park, as a result of aircraft overflights from adjacent Stinson Municipal Airport. Vibration monitoring was conducted at three (3) predetermined locations for a number of single-event situations. Vibration monitoring equipment was mounted, using plaster-of-paris, as approved by the National Park Service on mission structures." In conclusion, the "vibration levels measured for each mission and for all forms of aircraft did not exceed 0.02 in/sec which is far below even the most stringent vibration levels for historic structures. Air overpressure, less than 100 dB is also far below any damaging criteria."
9. King, K.W., et al., "Engineering Seismic	10. Raba-Kistner Consultants, Inc., "Report
Investigation of the Village of Paguate,	on Vibration Monitoring," Prepared for
New Mexico," USGS Administrative	Transplan, Inc., Project No. 786-024,
Report, August 29, 1986.	September 29, 1986.

 11. King, K.W. and Algermissen, S.T., "A Vibration Study of the Archeological Ruins, Hovenweep National Monument, Utah-Colorado," USGS Open-File Report 87-181, 1987. <u>http://pubs.usgs.gov/of/1987/0181/report.p</u> <u>df</u> 12. Battis, J.C. "Effects of Low Flying Aircraft on Archaeological Structures," Air Force Geophysics Laboratory, Hanscom AFB, Report No. AFGL-TR-88- 	Author Introduction: "Hovenweep National Monument contains six groups of unique, ancient, stone-adobe structures" that the Hovenweep Anasazi people began building around 1200 A.D. "at the head of small draws and on the rims of box canyons. The Hovenweep ruins are unlike any other Anasazi structures of the southwest in architecture and general setting." Author Discussion: Assuming "that the National Park Service will not permit the Hovenweep National Monument ruins to be subjected to larger amplitude of induced ground motions than they do at the Chaco Culture National Historic Park the suggested maximum induced-vibration level is 2.0 mm/sec," a conservative "peak-particle velocity measured on the structure itself. Therefore, we believe that the upper limit of ground velocity induced at the base of the structures should be 0.1 mm/sec in the 1.0–10.0 Hz frequency band." Via the following recommendations, "it is possible to limit the peak ground velocities to 0.1 mm/sec in the vicinity of the structures because of the small area involved. Normal automobile traffic should be kept a distance of 30 m from the base of the structures and heavy traffic and trenching equipment should be kept a distance of 50 m from the base of the structures and heavy traffic and trenching equipment should be kept a distance of 50 m from the structures." Specific recommendations are made for buried explosives and vibration equipment in the frequency range of 1-10 Hz. A suggested zoning map using these criteria is provided for the vicinity of the ruins. Other Summary ¹ : "Induced vibrations from aircraft overflights were measured at Long House, an Anasazi Indian site dating from approximately AD 1300. Aircraft overflights were performed by (various fighter and bomber) aircraft at altitudes from approximately AD 1300. over 1000 feet) above ground level. Seismometers on the Long House structure from approximately be over 1000 feet) above ground level. Seismometers on the Long House ranging from 60 to over 300 meters (200 to over 1000 f
0263, Environmental Research Papers, No. 1013, September 26, 1988.	archaeological sites, taken to be a peak vector sum wall velocity of 1.3 mm/sec (.05 in/sec). A method for determining the admittance functions for archaeological sites using a shotgun firing as acoustic source was tested, but found not useful for large, massive walls. The study concludes that (1) low overflights can induce measurable vibrations in these ancient structures; (2) the motions result from the direct pressure loads on the structure; and (3) the overflight induced motions do not constitute an appreciable threat to the sites."

Annotated Bibliography National Park Service

Vibroacoustic Studies for NPS Resource Impact Assessment v1.1 Intermountain Natural Resources Division

 13. King, K.W., et al., "Vibration Investigation of the Museum Building at White Sands National Monument, New Missile Range and the vibrations." Missile Range and the vibrations." 544, 1988. 13. King, K.W., et al., "Vibration as study on the buildi http://pubs.usgs.gov/of/1988/0544/report.p Author Discussion: " Author Discussion: " Chaco Culture Natio admage in the buildi phy of the main museum bu for those structures the structures by Sonic Booms." U.S. Air Potential Damage to Unconventional Structures by Sonic Booms." U.S. Air Program, Wright-Patterson AFB, Report Report No. 89-14), May 1990. Author and Editor: A computer program for the any other data source AI, worker data source AI, and source and source AI, and source and source AI, and and source AI, and and source AI, and and an other data source AI, and an an and an and and an and and an and and	Author Introduction: "White Sands National Monument is located in south-central New Mexico near the White Sands' Missile Rands are the building response of the museum-administration building at the White Sands National Monument. The study evaluated the vibration scropes of the museum-administration building at the White Sands National Monument. The study evaluated the vibration response of the museum-administration building at the White Sands National Monument. The study evaluated the vibration response of the museum-administration building at the White Sands National Monument. The study damage in the building response of the museum-administration building the two consequence of induced vibrations." Author Discussion: The "maximum velocity particle motion level of 2 mm/sec in the 1- to 20-Hz band accepted at the induced vibrations with the normal Historic National Historic National Park" is recommended "for the structures at White Sands National Monument. If this is adopted, then the normal Historic National Park" is recommended only for historic, irreplaceable adobe-masony structures or belicopters and low-flying, high-speed jet aircraft flying within a few thousand feet of the structures would not be acceptable. Also, additional road construction or heavy earth-tamping should not be nearer than approximately 200 feet of the maximum velocity in the normal feet of the structures that may have irreplaceable mud-adobe artifacts within."
--	--

ated Bibliography	al Park Service	
Annotated Bibliog	National Park	

Other summary ¹ : This report "presents an analysis of the potential damage effects from acoustic aerodynamic noise generated by low-flying, subsonic military aircraft on military training routes (MTRs), but it also applies to noise from civilian aircraft. Damage potential is estimated on the basis of statistical models Principal findings indicate that a small but finite probability of damage to some structures can be expected for heavy traffic of bomber aircraft on low altitude MTR flights. Similar flights of heavy helicopters at altitudes down to 50 ft. may cause significant damage to structures located close to their flight tracks. Careful planning for light helicopters, fighter and cargo/transport aircraft must also consider routes to avoid structural damage, even though it is less than those for bombers and heavy helicopters ." Author from section 5.4.1 (p. 5-10): "For historic sites, weakened (i.e., already cracked) Type B windows and plaster walls on wood frame buildings are the most susceptible to damage… Due to their lower assumed strength, damage potential for sensitive historic structures with intact roofs are estimated to have the highest damage potential for masoury structures withele low, indicate that such areas should be avoided for MTR routes for bomber aircraft wherever probability of damage, while low, indicate that such areas should be avoided for MTR routes for bomber aircraft wherever possible since the structures cannot be realistically repaired if damage does occur."	Author A Grande (Fueblo (Ruin and and com Author I sensitivi study ww Howeve adobe ar of histor knowled conserve mm/sec
15. Sutherland, L.C., "Assessment of Potential Structural Damage from Low Altitude Subsonic Aircraft," Wyle Laboratories Report WR 89-16(R), submitted to Martin Marietta Energy Systems, Inc., Oak Ridge, TN, June 1990.	 16. King, K. W., et al., "Induced Ground- Vibration Study at Pueblo Grande, Phoentx, Arizona," USGS Open-File Report 91-332, 1991. <u>http://pubs.usgs.gov/of/1991/0332/report.p</u> <u>df</u>

Annotated Bibliography National Park Service

Author Introduction: "Chaco Culture National Historic Park is a national park unit developed to protect and display unique Anasazi stone and adobe structures Some of the most complex and best preserved (of the over 2,000 known park) archeological sites are large stone pueblo and kiva complexes located in the upper confines of Chaco Canyon near the Bonito bridge The main objective of the vibration project was to document the vibrations that were induced into the archeological structures located near the Bonito bridge by the drilling operations and by the extraction of the bore-hole casings."	Author Conclusions: "No construction or trucking activities documented during this study period produced vibrations to the archeological structures which were above the specified maximum 2 mm/sec peak-particle motion level in the 1 to 20 Hz band-width. The attenuation study analysis show that motions induced from a vehicle hitting a bump are much greater than motions induced by normal drive-by a 3/4-ton pick-up truck Analysis of the data indicates that rotary drilling of the piling holes can be a vibration-safe method to install pilings near sensitive archeological or historic structures in Chaco Canyon Comparing the data derived from this project with the past experience of vibrations induced from drilling (King and others, 1986), it is likely that a similar drilling operation in sand or gravel could be accomplished at approximately 100 meters from a sensitive archeological site without inducing motions above 2 mm/sec peak-particle velocity limit in the 2-15 Hz bandwidth. .	The vibration study of Casa Rinconada indicated that vibrations induced by personnel or native activities such as dancing on the kiva floor are at higher frequencies than the natural frequencies of the structures and are not a vibration threat to the complex However, the vigas which form the lintels are sensitive to vertical load factors which would limit the personnel use; that is, personnel or equipment should not be allowed on the walls with the exception of the kiva floor bench. It would also be prudent to not allow mechanical equipment on or near the walls-lintels without previous vibration testing."	Author Introduction and Editor: This report is an excellent overall reference for aircraft noise effects on cultural resources. It presents a comprehensive "review of the existing scientific literature (up to 1991) concerning aircraft noise-induced damage to structures, with a focus on historical structures and cultural resources." It describes short term and long term effects. It includes published prediction models which "enable the estimation of probabilities of damage from aircraft operations and the specification of mitigation measures Summaries of the best available methods for the evaluation of damage to historical and cultural resources are provided," as well as a few specific mitigation measures. Vibration criteria are summarized in Table 2.3; a ranking and probability of aircraft noise induced structural damage is included in Table 4.1 . Two associated work products, a report on recommendations and rationale for further research and an annotated bibliography of reviewed literature, are contained in separate documents. Maximum ground motion velocity criteria of 2 mm/sec (0.08 in/sec), 2.5 mm/sec (0.1 in/sec) and 2 mm/sec (0.08 in/sec) are crited as adopted by various governments for historic buildings and sites.
17. King, K.W., et al., "Bonito Vibration Tests: Chaco Culture Historical Park," USGS Open-File Report 91-444, 1991. http://pubs.usgs.gov/of/1991/0444/report.p df			 Hanson, C.E., King, K.W., et al., "Aircraft Noise Effects on Cultural Resources: Review of Technical Literature," NPOA Report No. 91-3 (HMMH Report No. 290940.04-1), September 1991.

Annotated Bibliography National Park Service

Vibroacoustic Studies for NPS Resource Impact Assessment v1.1 Intermountain Natural Resources Division

Author Introduction: The Allegheny Portage Railroad National Historic Site was established "to protect and display the remains of a unique transportation system developed in 1840 One of the unique historic structures within the park is a stone arch bridge which used no mortar and has an under-arch not at a right angle (skewed) to the length of the bridge The National Park Service requested documentation and evaluation of the vibration environment of the unique and irreplaceable bridge," in part because it is believed that site-specific empirical data will result in better resolution and accuracy than structurel models when identifying the vibration parameters of a specific structure.	Author Objective and Discussion: The report documents "the vibrations induced into the Skew Arch Bridge historic structure by the traffic on the adjacent 4 lane highway and the susceptibility of the bridge to those vibrations No traffic or trucking activities documented during the study produced vibrations to the bridge above the specified maximum 2 mm/sec peak-particle motion level in the 1 to 20 Hz bandwidth. The largest peak-particle velocity of shaking measured on the bridge was approximately 1.0 mm/sec, induced by the motion of two trucks." A peak-particle velocity limit of 5 mm/sec is suggested as an acceptable upper level for induced vibrations at the bridge , and other recommendations related to highway road surface smoothness, construction, and traffic are made.	Editor: The letter provides preliminary recommendations based on induced vibrations at Mesa Verde and at the Balcony House, in particular. A sensitivity analysis for cliff and surface structures indicates they are most sensitive to frequencies in the 8 to 20 Hz range. Vibration levels due to generators, road construction/repair equipment, and snow removal equipment are summarized. A peak particle velocity limit of 2mm/sec in the 5 to 20 Hz frequency range is recommended for helicopters and traffic, and minimum distances for helicopters are recommended. Suggested controls for number of busses, pavement smoothness, vibrating paving equipment, snow plows, and helicopter use are provided.	Author Summary: "This study examines two sources of ground vibration at the Lincoln Memorial: ambient (or baseline) vibration and induced vibration." After analysis of the data, guidelines were recommended, "not only for the scheduled restoration of the raised terrace, but also for future construction and maintenance activities at the memorial." A peak particle velocity of 5 mm/sec was recommended as an acceptable upper level for induced vibrations at the monuments. It was recommended that additional testing be performed during construction in order to monitor the initial and maximum levels of induced vibration.	"The maximum motions induced in the memorial during this study were found to be from air traffic, both military and civilian," although "not enough information could be gathered to definitively determine the effect on the memorial." The report recommended "further study be undertaken in this area to develop guidelines for air traffic in the vicinity of the Lincoln Memorial." In addition, the report recommended further study on monument rotation and cracks via a long term monitoring system (detailed in a separate Hartman-Cox report, December 15, 1994).
19. King, K.W. and Carver, D.L., "Induced Ground-Vibration Study, Allegheny Portage Railroad Skew Arch Bridge," USGS Preliminary Report, 1991.		20. King, K.W. and Carver, D.L., "Vibration Tests—Mesa Verde," Technical letter, February 26, 1992.	 21. King, K.W., et al., "Vibration Analysis Study for the Lincoln Memorial: Preservation and Restoration of the Lincoln Memorial," 100% Report, Harman-Cox Architects, December 12, 1994 (contains March 1992 Technical Lincoln, Viscond Correct Sciences 25, 1994) 	Vibrations by King and Carver and January 20, 1994 Phase I Documentation of Induced Vibrations by King and King)

Editor: Due to concern with potentially damaging vibration sources, the Pueblo requested a vibration study and reports. This report contains a description of those frequencies at which the Pueblo will be most sensitive, as well as preliminary recommendations. Some initial vibration measurements were made. The natural frequencies of the structures were documented, along with observable amount of damping. Author Discussion: "The data also suggests that the buildings are/have absorbed a considerable amount of vibration frequencies and should be protected in the future." For example, a lack of damping for the natural swing (frequency) of the church "may indicate some internal damage from vibrations." It is speculated that heavy vehicle traffic adjacent to the church may be "the reason for some of the damage to the church; and, it is not likely to stop unless the traffic is rerouted or the building is structurally reconfigured."	Author Introduction: "This report shows the methods and results of a vibration study of the risks concerning the more fragile archaeological structures at Aztec Ruins National Monument. The study was made to discern what vibration frequencies are the more pertinent structures sensitive to, how far some of the sources of vibrations should be kept from the structures, and how much vibratory energy is induced to the structures from normal daily activities." The maximum vibration limit recommended for the fragile, ancient, wall paintings is 2 mm/sec peak particle velocity. A suggestive vibration "zoning" of the structures is included, as "a guide for safe future use of vibration sources near the ruins and for the future protection of the ruins."	Author Summary: The Mission San Miguel NHS contains "some of the finest historic frescoes and early religious paintings," and there is concern that they may be at risk from induced vibrations. The vibration limit for the fragile, interior painted walls of the church was recommended not to "exceed 2.0 mm/sec in the frequency bandwidth of 2.5 to 11 Hz. The church wall vibration amplification factors indicate that the ground shaking amplitudes on the ground near the church should not exceed 0.87 to 1.1 mm/sec to assure no further risk to the painted walls The vibrations from the vehicle traffic on the adjacent highways were not found to be in tune with the church's walls and are not a threat to the structures." However, some of the railroad traffic on the tracks adjacent to the Mission was found to be "inducing vibrations in tune with the natural vibrations of the church. The amplified induced vibrations from the rail traffic were at the threshold of damage to the frequency, therefore, the tuned, induced, vibrations from the rail deterioration of the frescoes." Since moving either the railroad tracks within 400 feet be kept in very good repair. No water should be allowed near the church's sub-foundation," and induced vibrations from other sources such as earth compacters, pile drivers, pile drivers, polosives, and trucks "should be controlled according to the suggested vibration zonation (plot) in this report."
 22. King, K.W. and King, E., "Documentation of Vibrations at Taos Pueblo-North and Taos Church, Phase I," Report for Taos Pueblo, February 3, 1994. 	23. King, K.W. and King E., "Vibration Investigation of Archaeological Structures, Aztec Ruins National Monument, New Mexico," Report for National Park Service, August 27, 1994.	24. King, K.W. and King, E., "Vibration Investigation of Mission San Miguel Arcangel, San Miguel, California," Report for Mission San Miguel, August 30, 1994.

Author Introduction: As part of construction of a new foundation system to rehabilitate a 1850-1920 period New Orleans French Quarter building (419 Decatur St.) and keep the structure stabilized for the Jean Lafitte National Historical Park general headquarters and public use, the pile driving method generally used in the lower Louisiana area is not deemed satisfactory by the National Park Service due to the effects of induced vibrations to the building and to adjacent structures. In order to establish the value of a new no-vibration-intrusive method for foundation installation, the National Park Service established operational criteria including documentation of the induced vibrations. The vibration documentation project also included the vibration level baseline tests, vibration risk investigations at the Percy-Lobdell Building and Chalmette National Cemetery tower, and recommendations for those structures.	Author Introduction: "This report shows the methods and results of a vibration study of the Bear Gulch visitor center at Pinnacles National Monument a stone veneer frame structure which was constructed by the CCC in 1936 The study/ report shows the vibration frequencies that are potentially damaging to the structure," reports the baseline level of natural vibrations in the area, "and establishes the level of vibratory energy that is being induced into the structure from public activities and Park operations." Author Summary: A 5 mm/sec peak-particle velocity is recommended as a good current maximum level for allowable vibrations at the visitor center, and recommendations are made for possible stabilization and preservation of the structure. The recommendations include restrictions on heavy vehicle traffic, continuously running generators and diesels, small cement mixers, and operating helicopters. A vibration survey is recommended in 1-2 years if stabilization is not accomplished.
25. King, K.W. and King, E., "Vibration Investigation of Jean Lafitte National Historical Park, New Orleans and Thibodeaux, Louisiana," Report, June 1995.	26. King, K.W. and King, E., "Vibration Investigation of Bear Gulch Visitor Center, Pinnacles National Monument, California," Report for National Park Service, Pinnacles National Monument, December 27, 1995.

 Author Discussion: Taos Pueblo contains one-of-a-kind, irreplaceable historic-archaeological structures. The report taos, New "presents the methods and results of the vibration study, including natural vibration frequencies, baseline vibration levels, and vibration from public activities and tribal operations. Recommendations are made for possible stabilization and preservation of the structures. Author Recommendations: Vibration levels at the Pueblo structures are recommended not to exceed 2 mm/sec in the 8-22 Hz range. The Pueblo buildings are sensitive to 8, 14, 16, and 22 Hz vibrations, and the church is at risk from heavy traffic. Recommendations include keeping the road by the church very smooth and prohibiting any vibration source of 8, 14, 16, or 22 Hz within 100 feet of the Pueblo. General tourist traffic should be at least 50 feet from the Pueblo helicopters, and no helicopter traffic should be allowed within 1000 feet of the Pueblo. Busses, heavy vehicles, and RVs with running generators should be restricted to parking areas outside of the plaza. A long term vibration monitoring programs is advised. 	agh SiteAuthor Summary: "As requested by NPS a vibration risk investigation was made at the Hough Site. The investigationrt, April,included the potential vibrations induced from Highway 180, public use of the area, and adjacent parking facilities. Theintent of the investigation was to determine if any additional cautions beyond those that the USFS-NPS are now employingmay be necessary for the future development of the site for public display, determine if the presented display plan willincrease the vibration risk to the runs, and discern if a more detailed future vibration investigation is warranted."Natural frequencies and damping rates for the structures were measured and ground-borne vibration attenuation functionswere determined. Recommendations were made to ensure vibration values would not exceed 2 mm/sec amplitude.	 Springs Author Introduction: "Pipe Springs National Monument consists of a Mormon built fort, a bunkhouse, a blacksmith shopharness room and a National Park visitor center." The study was conducted; a) to identify the vibration frequencies (at which) the structures are most sensitive; b) to document minimum distances for certain vibration sources; and c) to quantify induced vibration from traffic and daily activities. Recommendations are "presented for safe future use of vibration sources near the structures and for the future protection of the structures." Author Recommendations: A 5 mm/sec peak-particle velocity is recommended as a "maximum level for allowable maintenance" and "short-term vibration at the structures." A 2 mm/sec peak-peak velocity is recommended as a "maximum level for public or industrial development," with continuous operation and longer-term vibration. It is recommended that heavy vehicles be restricted "from a zone of 200 feet from the structures." Light vehicles and small cement mixers "should be restricted to a distance of 20 feet from the structures." Light vehicles and small cenent mixers "should be restricted in the Monument." A full vibration survey is recommended for any new highway construction within 300 yards or within 600 yards if any pile driving or explosives are used.
27. King, K.W. and King, E., "Vibration Investigation of Taos Pueblo, Taos, New Mexico," Report for Taos Council, January 8, 1996.	28. King, K.W. and King, E., "Hough Site Vibration Investigation," Report, April, 29, 1996.	29. King, K.W. and King, E., "Pipe Springs National Monument Vibration Investigation," Report, May-June, 1996.

Annotated Bibliography National Park Service

Vibroacoustic Studies for NPS Resource Impact Assessment v1.1 Intermountain Natural Resources Division

Author Introduction: "During the fall of 1991, a vibration study was conducted at Mesa Verde (National Park) on the Balcony House, Cedar Tree structure, and the resource building. The study determined the natural frequencies of the structures (and) induced vibrations to the structures from vehicle traffic, foot traffic, and low flying helicopters. The helicopter tests indicated that a viga type roof can amplify" the induced vibrations, "sufficient to cause stress cracks at the viga-wall connections (King, 1991). An unexpected observation made during the roof tests indicated that a very low hovering helicopter off to the side of the building may induce (thickness noise) and some very high amplitude vibrations of more concern than overhead flights Further evaluations were conducted by testing the explicit effects attributable to helicopter induced vibrations." A series of 34 vibration tests were scheduled at the Balcony House. "This short report presents an abbreviated version of those tests and results." Author Note and Summary: The vibration limit for one-of-a-kind, irreplaceable structures is recommended as 2 mm/sec. Relatively light helicopters can produce vibration amplitudes at high risk to structures in the plane of teet, along with time durations, are made for light helicopters in the 2,400 lb. range. Horizontal hovering in the plane of teet, along with time durations, are made for light helicopters in the 2,400 lb. range.	Author Introduction: "A cursory but thorough vibration inspection was made of the Tumacacori church and adjoining building during April, 1997." The study determined at "which frequencies the pertinent structures are most sensitive," and "vibrations induced by the cultural and industrial activities were documented on the ground near the church." Author Summary: The curuch was found to be very robust, with the larger, high walls amplifying the ground vibrations by a factor of 3 to 7. "However, considering the adobe-type construction and the historic worth of the interior of the church, the recommended allowable vibration limit should not exceed the usual 2 m/sec. " All but two of the walls the estable; however, the part of the structure with the highest vibration risk was found to be the west wall at the SW comer. It was recommended that this wall be pinned to the main west wall as soon as possible, to prevent further deterioration.
30. King, K. W. "Investigation of Helicopter	31. King, K.W., "Preliminary Overview of the
Induced Vibrations at Balcony House,	Vibration-Structural Characteristics at
Mesa Verde," Unpublished Report, 1996.	Tumacacori NHP," 1997.

Author Introduction: "The Tonto National Monument is a 1,120 acre reserve which contains several fragile, one-of-a-kind, Salado cliff dwellings. This study was conducted to establish the vibration sensitivity of pertinent structures at the Tonto National Monument, determine the vibration scaling functions for the area, and develop a vibration parameter which is protective to the archaeological structures." Natural frequencies of the structures, as well as ground attenuation functions, were measured.	Author Summary and Recommendations: "The irreplaceable, one-of-a-kind, archeological cave dwellings are built within slightly friable rock and are sensitive in the 3 to 14 Hz range and amplify the ground vibrations by a factor of 1.7 to 3. The ambient vibration background for the area is 0.004 -0.006 mm/sec The motions induced by traffic at the visitor center and induced by public visitation are no vibration risk to the structures," but "the structures can be damaged by induced vibrations from some construction equipment," and a person leaning on the walls could induce a large motion and damage the wall from some construction equipment," and a person leaning on the walls could induce a large motion and damage the wall when pushing off from the wall. "A 5 mm/sec peak-particle velocity would be a good maximum level for allowable vibrations at the less pertinent structures and most of the archaeological structures. The walls that exceed 60 inches in height should not be subjected to vibrations that exceed 2 mm/sec Aircraft and "especially helicopters should not pass within 200 feet of the cliff dwellings. Helicopters can hover for observation but beyond the safe 200 foot distance."	Author Discussion and Editor: The quarry visitor center at Dinosaur National Monument was a unique Mission 66 historic "building built to allow observation of a unique geologic feature." Before it had to be demolished, the building was "being damaged by differential compaction," as a large part of the structure was "built on expansive soils." This project defined those vibrations to which the structure was most sensitive and that might accelerate the damaging process. While buildings with steel I and H beams are normally very flexible and robust, the quarry visitor center was under severe stress and was acting as separate substructures. The damping values indicated that the building was not in immediate risk of vibratory damage; however if the differential displacement were to increase and the building were subjected to vibrations in the 4 to 9 Hz range, the damage would greatly accelerate.
32. King, K.W. and King, E., "Tonto National Monument Vibration Investigation," Report for Tonto National Monument, National Park Service, June 1998.		 King, K.W. and King, E., "Vibration Investigation of the Visitor Center-Quarry Site, Dinosaur National Monument," Report for National Park Service, Dinosaur National Monument, October 16, 1998.

Annotated Bibliography National Park Service

Vibroacoustic Studies for NPS Resource Impact Assessment v1.1 Intermountain Natural Resources Division

Author Introduction: "The Casa Grande National Monument is a unique site which contains a one-of-a-kind Hohokam multi- story building and an innovative engineered steel structure to protect that building. The two structures, one built approximately 650 years ago (the Great House) and one built approximately 60 years ago (the steel roof shelter) are a combination which allows protection and open observation of the archaeological building. The Hohokum building has (been) and currently is being damaged. The National Park Service is investigating the degree, the rate, and the type of damage; and methods of stabilizing the building. The purpose of this project is to define those vibrations (to which) the structure is most sensitive" and to integrate vibration data into a comprehensive computer model of the structure. Author Conclusion: While the original Great House construction of a multi-story, mud-adobe building, inter-supported with vigas and roof/floor beams, was likely very robust to vibrations, removal of the beams and collapse of pertinent building sections have compromised its structure, the physical inspection and natural frequencies of a historic building or archaeological structure, the physical inspection and natural frequency data from the Great House suggest an induced vibration limit of 8 mm/sec, between the NPS limit of 2.0 mm/sec and the Bureau of Mines limit of 12.5 mm/sec for an average one or two story frame house.	Editor: Vibration risk analyses were performed based on information provided by developers proposing to use explosive charges for 3D seismic surveys. NPS concerns included breaches in aquicludes (aquifer boundaries), contamination of surrounding plant life, the possibility of side "blow outs", and the formation of unsightly surface craters. Specific recommendations were made for shot hole arrays of various depths: for example, the backfill material, need for expansive plugs, and the setback distances from sags, trenches, tree pulls and drainage channels. Shallow holes generally had more requirements and greater setbacks.	Author Introduction: A vibration risk and stability investigation was conducted at Chaco Culture National Historical Park in April, 2001. "The objective of the project was to establish the vibration limits of construction equipment near the archaeological structures at Pueblo del Arroyo and Pueblo Kin Kletso." In order to accomplish this, several construction equipment sources were documented, ground attenuation functions were determined, vibration parameters of pueblo walls were analyzed, and induced vibration from those equipment sources was recorded. Author Discussion: "Previous studies have strongly suggested a 2mm/sec maximum amplitude limit (for) induced vibration limits by other nations such as Germany, Britain and Sweden." Specific setback distances ranging from 5 to 200 feet are recommended for ATVs, generators, bobcats, tractors. Canyon. This is in line with the maximum allowable vibration limits by other nations such as Germany, Britain and Sweden." Specific setback distances ranging from 5 to 200 feet are recommended for ATVs, generators, bobcats, tractors. In particular, the walls on the NE corner of Pueblo del Arroyo, the SW corner of Pueblo Kin Kletso, and the North-center area of Kin Kletso are sensitive and "should not be exposed to any vibrations exceeding 2 mm/sec until future stabilization is accomplished."
34. King, K.W. and King, E., "Casa Grande National Monument Vibration Investigation," Report for National Park Service, December 1998.	35. King, K.W., "Vibration Assessment, 3-D Seismic Surveys: Beaumont, Jack Gore Baygall, Neches Bottom, and Lance Rosier Units, Big Thicket National Preserve," 1998-2001.	36. King, K.W., "Vibration Study - Pueblo del Arroyo and Pueblo Kin Kletso," Report, April 2001.

Author Introduction: This study was initiated "to aid the protection of one-of-a-kind rock pinnacles (at) the Chiricahua National Monument a 12,000 acre national preserve to protect the geologic and historic features of an eroded caldera area." The project investigated "the induced motions from standard construction equipment and helicopter operations," and recommended limits for their use. A vibration sensitivity analysis was conducted, known vibration sources were documented, and ground attenuation functions were developed. Minimum source distances were recommended to reduce vibration damage risks. Author Recommendations: "The pinnacles act and respond similar to cantilevered structures The general accepted level of induced vibrations could be as high as 2.5 cm/sec in the 1-20 Hz bandwidth However, as these are one-of-a-kind and are totally irreplaceable a 1.0 cm/sec limit would be more prudent" as a maximum recommended value. "The data shows that climbers, wind, and helicopters can be a risk to some of the pinnacles." Limits are suggested for helicopters, vibratory rollers, and blasting.	Author Introduction and Editor: The Livingston Depot is a historic structure designed to draw and welcome tourists traveling to Yellowstone National Park via the Northern Pacific Railroad. It originally served as the headquarters for the Northern Pacific's Central Division. While rail traffic still passes by the structure, the Depot no longer functions as a train station. It now contains a museum providing historic exhibits and cultural programs for the benefit of local residents and visitors from around the world. This project was initiated "to aid the protection of these one-of-a-kind historic structures," by identifying "those areas of the structures that may indicate instability" and could require protective rehabilitation. A vibration sensitivity (natural frequency) analysis was conducted, vibration source levels were documented, and ground attenuation functions were developed, in order to identify minimum distances for reducing vibration damage risk. Author Discussion: "The general vibration limits recommended by the Bureau of Mines for masonry structures is 12 mm/sec in the bandwidth of 2-20 Hz Germany, Britain and Sweden have lowered the allowable vibration levels to approximately 2-5 mm/sec for sensitive laboratory equipment, museum displays, and historic structures." It is contradictory; while "the normal vibration limit for an operating railroad station would be 12-25 mm/sec, the normal limits for a museum containing vibration limit for an operating railroad station would be between 2 and 5 mm/sec in the bandwidth of 2-20 Hz."
37. King, K.W., "Chiricahua Pinnacle Vibration Investigation," Preliminary Report for Chiricahua National Monument, August 2001.	38. King, K.W. and King, E., "Livingston Depot Vibration Assessment," Report for Livingston Depot Center, Fall 2001.

Author Scope: "The purpose of this project is to evaluate the condition of the historic structure known as Kozlowski's (Trading Post) and to develop recommendations for preserving the historic fabric of the structure," located at Pecos National Historic Park. The vibration parameters (natural period and damping) were established, the rate of attenuation around the structure was found, vibration levels from construction equipment were documented, and minimum distances were recommended.	Author Recommendations: "Due to the robustness and condition of the (existing) station," 5-8 mm/sec was recommended as an upper limit of induced vibrations. "If and when the station is rehabilitated to its semi-original (state of) construction, then the upper limit of induced vibrations should be lowered to 2 mm/sec." Minimum distances of 100 and 200 feet were recommended for heavy construction equipment and blasting. In addition, it was recommended that the adjacent highway be kept smooth and moved further away, if possible.	Author Introduction: "This document is a revision of technical advisory TAV-96-01-R9201 with the same title, prepared by the same author, dated June 13, 1996 The advisory covers general vibration principles, vibrations caused by construction and operation of transportation facilities, criteria used by the California Department of Transportation (Caltrans), impacts, vibration study approaches, possible mitigation, and screening procedures to identify potential vibration problems in the field."	Caltrans Criteria: Table 2 (p. 11) contains a range of criteria for continuous vibration, along with potential damage risk to buildings. A peak particle velocity of 2 mm/sec is listed as the "recommended upper level of the vibration to which ruins and ancient monuments should be subjected." 5 mm/sec is the "threshold at which there is a risk of "architectural' damage to normal dwelling – houses" and special types of finishes. At 10-15 mm/sec, vibration "would cause 'architectural' and possibly minor structural damage."
39. King, K.W. and King, E., "Vibration Investigation of Kozlowski Trading Post," Report for Pecos National Historic Park, National Park Service, November 17-19, 2001.		40. Hendricks, R. Transportation Related Earthborne Vibrations (Caltrans Experiences). California Department of Transportation, Division of Environmental Analysis, Technical Advisory, Vibration	TAV-02-01-R9601, February 20, 2002.

Annotated Bibliography National Park Service

Vibroacoustic Studies for NPS Resource Impact Assessment v1.1 Intermountain Natural Resources Division

Author Introduction: "The purpose of this work is to evaluate the vibration risk that an increase in logging truck traffic may impose on the Pigeon Ranch," the Glorieta Battlefield National Historic Landmark structure, "and to document the vibrations being induced by present day, normal traffic The structure is an important western United States' wagon trail and civil war edifice that figured prominently during the era of the Santa Fe Trail and the Battle of Glorieta Pass The structure was tested for its natural frequencies (those vibrations that the structure is most sensitive) and the amount of induced vibrations from traffic on the adjacent road. Vibration attenuation factors were derived for future planning." Author Analysis and Recommendations: "Vibration studies at Hovenweep, Casa Grande, Mesa Verde, etc. as well as studies made in Great Britain, Sweden, and Germany have strongly suggest that an upper vibration limit for one-of-a-kind, historic, adobe-stone structures. Modern masonry-adobe structures (unreinforced) could have a higher limit; more near 6 mm/sec (which is lower than the recommended 12 mm/sec limit for reinforced) could have a by the structures by the structure walls, when heavy logging trucks may pass by the structure, and relocation of the road, if possible.	Author Project Description and Recommendations: As part of a DOT project to "repave Big Bend National Park highway 16 from Old Castolon to Santa Elena Canyon," this study was done "to discern the vibration risk to historic structures located along highway 16. Historic structures that are located near the Old Maverick road were also checked Twelve historic structures tructures tructures were inspected," including four identified by NPS and the author "for more thorough testing." Natural frequencies and damping rates were identified for key structures, as well as the vibration attenuation rate around the structures. Recommendations included temporary detuning of sensitive walls, temporary rehabilitation at the Rock House, relocation of the road away from the structure at Tomas Hernandez, and use of non-vibratory compactors (rollers).	Author Abstract: A new highway with a tunnel was planned to be built over a decorated part of the Milandre cave, in the Swiss Jura, with a rich speleothem population. "In order to prevent damage in the cave, a study was conducted in the framework of an impact study. One of the goals was to evaluate the risk of speleothem rupture caused by explosive shots that will be used to excavate the tunnel portal. To this end, the speleothems' vulnerability to ground shaking was compared with the observed accelerations induced by experimental explosions. This procedure allowed (the investigators) to determine maximum acceptable explosive charges."
41. King, K.W. and King, E., "Vibration Investigation of Glorieta Battlefield National Historic Landmark- Pigeon Ranch Structure," Report, August 2002.	 King, K.W. and King, E., "Historic Structure Vibration Investigation, Highway 16 and Maverick Road-Big Bend National Park," Report, December 2002. 	 Lacave, C., et al. "Prevention of speleothem rupture during nearby construction," Environmental Geology, Vol. 43, Issue 8, April 2003, pp. 892-900.

Annotated Bibliography National Park Service	Vibroacoustic Studies for NPS Resource Impact Assessment v1.1 Intermountain Natural Resources Division
44. King, K.W. and King, E., "Pueblo del Arroyo – Refraction Tests and Wall Damping Study," Report, June 2003.	Author Summary: "A vibration investigation (was conducted) at Pueblo del Arroyo from June 2, 2003 through June 8, 2003. The objective was to see if a pattern of vibration parameters (specifically, damping) exists (to) better understand the evolving foundation/wall problems at the complex and to (see) what extent geophysical refraction methods may help understand the potential underlying problems at the complex Accordingly, vibration parameters were documented, and short high-resolution refraction lines (traverses) were performed.
	Author Discussion: None of the pueblo walls had measured "damping values out of the norm expected for walls No tall or average height walls had damping values indicating abnormal stiffness." White no immediate high risk walls were identified, "the walls of rooms 27, 141, and 102 are at moderate risk." Although the refraction lines "resolution was not sufficient to identify specific buried walls, voids etc.," it did illuminate the water table with "probable wet sand at 48-52 foot depth" and "bedrock at approximate 85-foot depth consistent across the complex."
45. King, K.W. and King, E., "Vibration Study - Fort Bowie National Historic Site," Report, July 2003.	Author Introduction: A vibration risk and stability investigation was conducted at Fort Bowie National Historic Site in May, 2003. The vibration sensitivity of the structures was identified via assessment of natural frequencies and damping rates. The vibration attenuation rate of the ground around the structures was measured, as well as vibration due to typical quarry blasts.
	Author Discussion-Recommendations: "The standard recommended vibration limit for homes is 12-15 mm/sec in the 1- 15 Hz bandwidth (limits established by the old Bureau of Mines); but the general recommendation for irreplaceable, one-of-a-kind Anasazi-Hohokam type structures is 2 mm/sec. The Ft. Bowie structure type and sensitivities place them somewhere between these two limits," resulting in a recommended "conservative allowable maximum vibration limit of 4-6 mm/sec peak amplitudes in the 1-20 Hz bandwidth." Recommended minimum distances for blasting, vibra-rollers, compactors, generators, cement mixers, heavy trucks, light trucks, ATVs, and helicopters are also provided.
46. King, K.W., "Construction Vibration Studies for Pinnacles and a Natural Bridge, General Hitchcock Highway— Project AZ PFD 39-1 (7)," Report, September 2003.	Author Project Description: This investigation was conducted "to characterize the natural vibration properties and potential construction vibration response of selected pinnacles and natural bridge features located along the General Hitchcock Highway construction project" in September 2003. Twenty pinnacles were tested for vibration sensitivity. Vibration attenuation functions were derived for three ground types in the construction area. "Induced vibration functions were also derived for the Hamm compactor, hoe ram system, and a test blast."
	Author Summary: Only two of the pinnacles examined had a low damping characteristic potentially signifying a tendency toward instability, although only one of those pinnacles was believed to be potentially impacted by vibration from the Hamm compactor. Blast size during the test period was not well documented, leading to the conclusion "explosive series larger or closer to the pinnacles than the September 10 th construction blast are a potential vibration risk to certain pinnacles."

 Author Introduction: "This project was initiated to aid the protection of one-of-a-kind rock inscriptions," including carvings in "from prehistoric Anasazi era through the Spanish occupations of 16-1700s to the emigrant trains of the 1800s and cattle drives and travelers of the late 1800s and early 1900s." This project investigated the induced motions from highway traffic and public foot traffic. Author Discussion and Recommendations: The rock columns were tested for natural frequencies, vibration sources were documented, and the attenuation functions for ground-borne vibration were determined. "The natural frequencies of the rock columns (0.3-1.5 Hz) are far below those induced by the traffic on the adjacent highway be checked periodically for smoothness, and any vibration from quarry blasts be documented. It was also recommended that no new roadways, rock moving, drilling, blasting, or other heavy construction be allowed within 300 feet of the inscriptions or ruins without a new vibration study. 	Author Project Description: (The study, analysis and results are very similar to a parallel effort in Saguaro National Park, a As part of reworking and repaving of a portion of the Walnut Canyon entrance road of Carlsbad Caverns National Park, a number of historic rock retaining walls were tested "to characterize the natural vibration properties and potential construction vibration risks to these historic walls." Induced vibrations were documented and vibration attenuation functions were determined. Author Discussion: Vibration limits were derived from past experience, including NPS acceptance of "a 2mm/sec vibration limit at several Hohokam and Anasazi structures, (which) is in agreement with the British, Swedish, and German standards at or near historic and normal risks should be avoided," it is believed that the induced vibration limit for average homes," but since the walls "are historic and normal risks should be avoided," it is believed that the induced limit (is recommended) in the 30-40 Hz bandwidth." It is recommended "that the motorized, vibratory compactors should not operate with the vibrator turned on within 2.3 flow the walls." Although smaller, slide compactors can be allowed, large compactors should hor operate with the vibrator turned on within 2.3 flow the walls." Although smaller, slide compactors can be allowed, large compactors should their vibrators and use the roller's weight only within 30 feet of the walls.
47. King, K.W. and King, E., "El Morro National Monument Preliminary Vibration Study," Report, September 2003.	 48. King, K.W., "Historic Wall Vibration Study at Carlsbad National Park, Walnut Canyon Entrance Road—DOT-New Mexico PRA cave 10(1)," Report, December 2003.

Author Project Description: (The study, analysis and results are very similar to a parallel effort in Carlsbad National Park)	Author Project Description: As part of the DOT project to repave Big Bend National Park highway 16 from Old Castolon to
As part of reworking and repaving of a portion of the Cactus Forest Drive in Saguaro National Park, a number of historic	Santa Elena Canyon, this phase 2 study was done to re-check the vibration parameters of pertinent historic structures located
rock retaining walls were tested "to characterize the natural vibration properties and potential construction vibration risks to	along highway 16, to install protective buttresses, to document vibration from new sources, and set recommended setback
these historic walls." Induced vibrations were documented and vibration attenuation functions were determined.	distances for certain construction equipment. "The six historic structures were re-tested for natural frequencies and vibration
Author Discussion: Vibration limits were derived from past experience, including NPS acceptance of "a 2mm/sec	damping" rate. Three construction equipment vibration parameters did not find significant differences, with the exception of La
vibration limit at several Hohokam and Anasazi structures, (which) is in agreement with the British, Swedish, and	Coyota major walls, which were found to be unstable and at high risk of failure. Road work did not produce vibration in
German standards at or near historic structures. The Bureau of Mines published that 25 mm/sec is a good limit for	excess of the 2 mm/sec limit. Shoring of the walls reduced motion amplification, increased frequency of sensitivity, and
average homes," but since the walls "are historic and normal risks should be avoided," it is believed that the induced	increased damping. Footnote: "The conservative vibration limits (2 mm/sec) are based on one-of-a-kind , irreplaceable,
vibration limit (is recommended) in the 30-40 Hz bandwidth." It was found that the vibration attenuation function is low and	state-national historically important structures. The structures are usually constructed of masonry, mud, or adobe
vibration energy does not diminish quickly with distance. It is recommended "that the motorized, vibratory compactors	with little or very poor support to divert the induced structures are usually constructed of masonry, mud, or adobe
should not be allowed within 30-40 fet of the historic walls." Although "smaller slide compactors or low-range compacton	with little or very poor support to divert the induced structures is similarly based on more robust
are a low risk to the walls," the large construction compactors should turn off their vibrators and use the roller's weight only	masonry-adobe structures which have roof-wall support system, may have wall buttress, locking corners etc. The
within 30 feet of the walls." the large construction compactors should turn off their vibrators and use the roller's weight only	"normal" value is approximately half again lower than the limit for a sensitive wood frame structure with a truss or
within 30 feet of the walls.	"normal" value is approximately noted to based on experience by author K. King)"
49. King, K.W., "Historic Wall Vibration	 King, K.W., "Big Bend National Park
Study at Saguaro National Park, Cactus	Historic Structure Vibration Project Phase Vibration Risk Mitigation and
Forest Drive—Highway Project AZ PRA	Documentation—Highway 16," Report,
SAGU (500)," Report, December 2003.	August-November 2005.

Author Text: "The most important principal to discern the vibration risk to a structure is the structure's raison d'être or underlying use. Is the structure a modern structure built within the recent UBC limits or is it a historic-archaeological one-of- a kind, irreplaceable, state or national heritage structure? The two structures do not reasonable fit within the same vibration risk limits. The older structure will not have homogeneous construction, flexible joints, and proper roof-wall, window-door support and many internal structural strains not evident by visual inspection. A strict numerical vibration limit will in many cases be either too restrictive to construction near the average structure or too generous for the "irreplaceable" structure. However one must note; many older wooden frame structures from the 17 and 1800s are very robust especially those built around mining operations or heavy incumbent weather. Some of these structures are classified as "historic" but should be classified with the more modern frame buildings for vibration risks analysis. Proper judgment can only be made by field inspections of the structures.	The engineering parameters most important to all structures that may be at vibration risk are the structures' natural vibration frequency(s) and the damping rate at those frequencies Knowledge of these two parameters and the "underlying use" described above is necessary before a risk value or a reasonable vibration limit can be integrated into an operation that may induce such motions. The source(s) of vibrations also must be investigated. If the source is inducing frequencies which are similar to the natural frequencies of a structure, the structure will "resonate" or amplify those vibrations. This amplification greatly increases the structure's vibration risk The distance/attenuation of the source from the structure is an important consideration as are the soils beneath the structure." Assessment of these factors is shown using a variety of case studies and example field projects, each with different conditions.	Author Abstract: "This report is the second edition of a guidance manual originally issued in 1995 which presents procedures for predicting and assessing noise and vibration impacts of proposed mass transit projects. All types of bus and rail projects are covered. Procedures for assessing noise and vibration impacts are provided for different stages of project development, from early planning before mode and alignment have been selected through preliminary engineering and final design. Both for noise and vibration impact criteria that are used to assess the magnitude of predicted impacts. A range of mitigation measures are described for dealing with adverse noise and vibration impacts." Table 12-3 contains a range of construction vibration damage criteria tanging from 0.5 in/sec for reinforced concrete to 0.12 in/sec for fragile, old buildings that are extremely succeptible to vibration damage. "This guidance will be of interest not only to technical specialists who conduct the analyses but also to transit agency staff, federal agency reviewers, and members of the general public who may be affected by the projects."
 51. King, K.W. and King, E., "Case History On Vibration Risk Investigations," #1- Final Draft, 2005. 		 52. Hanson, C.E., et al. Transit Noise and Vibration Impact Assessment. U.S. Department of Transportation Federal Transit Administration Report No. FTA- VA-90-1003-06 (May 2006). http://www.fla.dot.gov/documents/FTA N oise and Vibration Manual.pdf

Vibroacoustic Studies for NPS Resource Impact Assessment v1.1 Intermountain Natural Resources Division	 Author Cover Letter: "The purpose of the noise and vibration assessment was to evaluate the impact of noise and vibration oor / Mission Author Cover Letter: "The purpose of the noise and vibration assessment was to evaluate the impact of noise and vibration from various transportation sources including aircraft overflights, train, and road way vehicles on the Mission San Juan Capistrano site in San Antonio, Texas. The assessment consisted of the direct measurement of ambient noise and vibration ner Icapistrano site in San Antonio, Texas. The assessment consisted of the direct measurement of ambient noise and vibration ner Icapistrano site in San Antonio, Texas. The assessment consisted of the direct measurement of ambient noise and vibration ner Icapistrano site in San Antonio, Texas. The assessment consisted of the direct measurement of ambient noise and vibration ner Icapistrano site in San Antonio, Texas. The assessment consisted of the direct measurement of ambient noise and vibration ner Icapistrano site in San Antonio, Texas. The assessment consisted of the direct measurement of ambient noise and vibration ner Icapistrano structure are expected vibration for the San Juan Mission structure are expected as a result of aircraft overflights, nearby freight train traffic, or from other sources located near the Mission site." 	 way Research Author Introduction: This is "a comprehensive compilation of current and successful practices that address construction rask 72: hak 72: The goal of this compilation is to help vibration impacts on historic buildings adjacent to roadway construction projects. The goal of this compilation is to help historic preservation resource agencies and organizations, departments of transportation (DOTs), and the public understand ects to Historic preservation resource agencies and organizations, departments of transportation (DOTs), and the public understand historic preservation resource agencies and organizations, departments of transportation (DOTs), and the public understand ects to Historic arsportation impact studies." A literature search was conducted "to identify the current state of the art for assessing the fragility of historic structures and y: Wilson, their susceptibility to damage, for monitoring vibration transmission from construction projects, and for mitigating potentially damaging vibration." State DOTs and other agencies were surveyed "to understand how they currently address its issue and to identify several case studies." This report summarizes those efforts "and provided in Table 1, p. 9 (part his issue and to informative case studies." A summary of vibration criteria from the literature search is provided in Table 1, p. 9 (part 1), with recommended vibration limits ranging from 0.08 in/sec (2 mm/sec) for ruins and ancient monuments to 0.5 in/sec (12.7 mm/sec) for historic buildings in good state of maintenance. "A recommended guideline approach for addressing construction vibration vibration buildings has also been provided." 	 Author Introduction: "This manual provides practical guidance to Caltrans engineers, planners, and consultants who must idance Manual. Author Introduction: "This manual provides practical guidance to Caltrans engineers, planners, and consultants who must ransportation (Caltrans) projects The guidance and procedures provided in this manual should be treated as screening tools for assessing the potential for adverse effects related to human perception and structural damage. General information tools for assessing the potential for adverse effects related to human perception and structural damage. General information on the potential effects of vibration on vibration-sensitive research and advanced technology facilities is also provided, but a discussion of detailed assessment methods in this area is beyond the scope of this manual." Table 2 (p. 11) contains a range of criteria for continuous vibration, along with potential damage risk to buildings. A peak particle velocity of 2 mm/sec is listed as the threshold for risk of "architectural" damage to normal buildings and special types of finishes. At 10-15 mm/sec, "architectural" and possibly minor structural damage is expected.
Annotated Bibliography National Park Service	 Tillar, B.J. "Noise and Vibration Survey For Stinson Municipal Airport / Mission San Juan," Prepared for City of San Antonio ESD by Raba-Kistner Consultants, Inc., Project No. ASF08-089- 00 and -01, July 10, 2008. 	 54. National Cooperative Highway Research Program (NCHRP) 25-25/Task 72: Current Practices to Address Construction Vibration and Potential Effects to Historic Buildings Adjacent to Transportation Projects. Report prepared by: Wilson, Ihrig & Associates, ICF International, and Simpson, Gumpertz & Heger, September 2012. 	 55. Andrews, J., et al. Transportation and Construction Vibration Guidance Manual. California Department of Transportation (Caltrans), Division of Environmental Analysis, Report No. CT-HWANP-RT- 13-069.25.3, September 2013.

23

¹ Hanson, C.E. and N. Peterson. Aircraft Noise Effects on Cultural Resources: Annotated Bibliography. HMMH Report No. 290940.04-3 (additional work product #2 for NPOA Report No. 91-3). Prepared by : Harris Miller Miller Miller & Hanson Inc. Prepared for: National Park Service, U.S. Department of the Interior, NPS-DSC Contract No. CX-2000-0-0025, Work Order No. 4, May 1993.



Materials in Use in U.S. Interstate Highways

Materials Usage

Natural aggregates (construction sand and gravel and crushed stone) make up the largest component of nonfuel mineral materials consumed in the United States (fig. 1). Most of these materials are used in construction activities, such as in buildings and roads. In highways, natural aggregates are incorporated into asphalt and concrete and are used as road base.

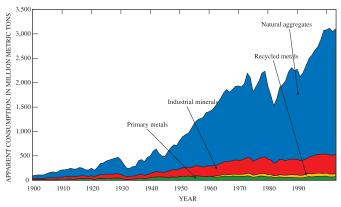


Figure 1. Graph showing U.S. apparent consumption of raw materials.

Roads and Highways

Comprising 9.6 million square kilometers (3.7 million square miles), the United States is the third largest country in the world. With a large, complex economy, the United States requires a vast system of roads and highways in order to move goods and supply services and for other travel purposes. Almost 3 trillion vehicle-miles (4.8 trillion vehicle-kilometers) were traveled in the United States in 2004 (Bureau of Transportation Statistics, 2005). There is almost 4 million miles (6.5 million kilometers) of roads in the United States, with just over 45,000 miles [73,000 kilometers (km)] composing the Interstate Highway System (fig. 2) (Federal Highway Administration, 2004). The total distance of U.S. roads combined could circle the Earth at the equator 160 times; the interstate highways, almost two times.

The Interstate Highway System, formally known as the Dwight D. Eisenhower National System of Interstate and Defense Highways, began to be constructed in the 1950s. Interstate highways were required to meet specific standards to ensure a long service life and provide safe travel. Standards included limited access, a design to accommodate vehicle speeds of 50 to 70 miles per hour (80 to 113 km per hour), a minimum of two travel lanes in each direction, 12-foot [3.7-meter (m)] lane widths, 10-foot (3m) paved right shoulder, and a 4-foot (1.2-m) paved left shoulder (Federal Highway Administration, 2006). A generalized cross section of an interstate highway is shown in figure 3.

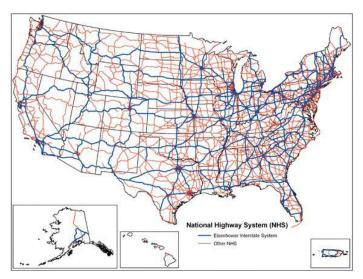


Figure 2. Map showing the National Highway System. Interstate highways are drawn in blue. Map from Federal Highway Administration (2006b).

Materials in Use

The materials used to construct interstate highways are in continuous use except for those replaced during maintenance and lost through wear and tear. Even during maintenance much of the concrete and asphalt that is removed is eventually placed back in the highway. A U.S. Geological Survey study showed that, in the Denver, Colo., area in 1996, 80 percent of asphalt pavement debris and 50 percent of cement concrete debris were reused in some capacity, thereby reducing the need for new material from mining opeartions (Wilburn and Goonan, 1998).

Figure 4 shows the total quantity as of 2006 of selected mineral materials estimated to be in use in the roadways composing the Interstate Highway System. The data that were used to




Figure 3. Cross section showing of a typical interstate highway with concrete pavement. Data from Bob Bisgard, Asphalt Paving Company, Golden, Colo., oral commun., 2005.

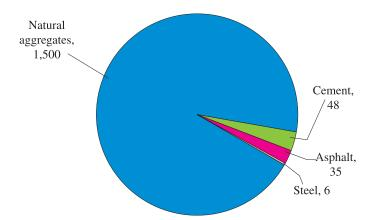


Figure 4. Pie chart showing selected materials estimated to be in use in the National Highway System. Data are in million metric tons.

develop figure 4 were extrapolated from published information giving the average quantities of material inputs per million dollars of construction for major highway construction (Federal Highway Administration, 2003). Estimates are based on a generalized model of the Interstate Highway System in which all roadways of the system have uniform characteristics. The materials used in this analysis were natural aggregates (used in asphalt, concrete, and as road base), asphalt (used as a binder with aggregates to produce asphalt pavement, or "blacktop"), cement (used as a binder with aggregates and water to produce concrete; excludes cement in concrete pipe), and steel (used as culvert pipe, reinforcements, and structural support). Bridge railing, clay pipe and tile, concrete pipe, corrugated aluminum culvert, guardrail, and lumber were not included in the analysis.

This analysis is based on a 42,500-mile (73,000-km) Interstate Highway System with four 12-foot (3.7-m) wide lanes. Sixty percent of the system is paved with concrete that is 11 inches (28 centimeters) thick. By volume, concrete is typically 60 to 75 percent aggregate, 15 to 20 percent water, 10 to 15 percent cement, and 5 to 8 percent entrained air (Portland Cement Association, 2006). The weight-percent of cement in concrete is similar. For this analysis concrete was assumed to be 12.5 weight-percent cement.

The analysis shows that a total of approximately 1.5 billion metric tons (Gt) of aggregates, 35 million metric tons (Mt) of asphalt, 48 Mt of cement, and 6 Mt of steel is in place in interstate highways. These estimates illustrate the large quantities of these materials used in the Interstate Highway System.

The 1.5 Gt of aggregates estimated to be in interstate highways is more than 50 percent of the combined estimated sand and gravel and crushed stone used in construction in the United States in 2005. The 35 Mt of asphalt used in 2005 is slightly more than the total estimated asphalt and road oil used in the United States in 2000 (Kelly, 2005). The 48 Mt of cement is equivalent to almost 40 percent of the cement used in the United States during 2005 (van Oss, 2006).

Summary

The vast system of roads and highways in United States provides a critical service to the country's economy and people. The construction of these roads and highways has required and continues to require large quantities of materials, such as aggregates, asphalt, cement, and steel. The materials are providing services every time the road or highway is used.

References Cited

- Bureau of Transportation Statistics, 2005, National transportation statistics 2005, Table 1-32—U.S. vehicle-miles: Bureau of Transportation Statistics Web site at http://www.bts.gov/ publications/national_transportation_statistics/html/ table_01_32.html. (Accessed May 26, 2006.)
- Federal Highway Administration, 2003, Highway statistics, 2003, Usage factors for major highway construction materials and labor: Federal Highway Administration Web site at http://www.fhwa.dot.gov/policy/ohim/hs03/htm/pt4.htm. (Accessed January 21, 2006.)
- Federal Highway Administration, 2004, Highway statistics, 2004, Section V—Roadway extent, characteristics and performance, Table HM-15: Federal Highway Administration Web site at http://www.fhwa.dot.gov/policy/ohim/hs04/htm/hm15.htm. (Accessed January 21, 2006.)
- Federal Highway Administration, 2006a, Dwight D. Eisenhower National System of Interstate and Defense Highways: Federal Highway Administration Web site at http://www.fhwa.dot.gov/ programadmin/interstate.html. (Accessed January 13, 2006.)
- Federal Highway Administration, 2006b, National highway system (NHS): Federal Highway Administration Web site at http://www.fhwa.dot.gov/hep10/images/nhsjpg.jpg. (Accessed April 19, 2006.)
- Kelly, T.D., 2005, Organics (nonrenewable), *in* Kelly, T.D., and Matos, G.R., comps., Historical statistics for mineral and material commodities in the United States (ver. 1.0): U.S. Geological Survey Data Series 140, available only online at http://minerals.usgs.gov/minerals/ds/2005/140/organics.pdf. (Accessed January 31, 2006.)
- Portland Cement Association, 2006, Concrete basics, Portland Cement Association Web site at http://www.cement.org/ basics/concretebasics_concretebasics.asp. (Accessed February 9, 2006.)
- van Oss, H.G., 2006, Cement: U.S. Geological Survey Mineral Commodity Summaries 2006, p. 44-45. (Also available online at http://minerals.er.usgs.gov/minerals/pubs/commodity/ cement/cemenmcs06.pdf.)
- Wilburn, D.R., and Goonan, T.G., 1998, Aggregates from natural and recycled sources—Economic assessments for construction applications—A materials flow analysis: U.S. Geological Survey Circular 1176, available only online at http://pubs.usgs. gov/circ/1998/c1176/c1176.pdf. (Accessed April 24, 2006.)

For more information, contact:

Daniel E. Sullivan U.S. Geological Survey Box 25046 Denver Federal Center, Mail Stop 750 Denver, CO 80225–0046 Telephone: (303) 236–8747 x267 E-mail: desulliv@usgs.gov

Date: 10-09-18

Item No. 34

From: Anderson, Lynn
Sent: Wednesday, October 24, 2018 9:31 AM
To: Nicol, Colleen <<u>CNicol@riversideca.gov</u>>
Cc: Gardner, Mike <<u>MGardner@riversideca.gov</u>>
Subject: Ward 1 (Wood Streets) Constituent Donatella called

And asked that the Council Members be advised that she opposes the Warehouse on the Northside. She feels any compromise that allows it to move forward is not acceptable. She hopes the Council will not allow it to proceed.

Thanks,

Lynn Anderson

City of Riverside City Council Assistant - Ward 1 Direct: 951-826-5242 Cell: 951-966-8614 <u>RiversideCA.gov</u>



November 8, 2018

Brian Norton Senior Planner City of Riverside 3900 Main Street, 3rd floor Riverside, CA 92501

Subject: Response to Sharon Trujillo-Kasner Comment Email Dated November 7, 2018

Dear Mr. Norton:

This letter is written in response to comments received by the City of Riverside from Sharon Trujillo-Kasner relating to vibration impacts to the Trujillo Adobe. Please see our responses below.

Ms. Trujillo-Kasner provides the following comments:

"I have attached the <u>National Parks Service Vibroacoustic Studies for NPS Resource Impact Assessment</u> (9/23/2014) stating automobile traffic should be no closer than 98.42 feet and heavy truck traffic should be no closer than 213.25 feet to the foundation of a Historic building including Adobe structures....And now I ask how can you compare the foundation of a modern freeway to the aged streets of the Northside? Freeways have solid graded foundations, compacted layers of various materials and are, at least, 32 inches* thick! The aged asphalt on Center Street sits on whatever dirt happened to be there, a curb on one side, and is, at most, 4 inches thick. Now really, can you say the impact of heavy truck traffic is the *same* on both?"

The document Ms. Trujillo-Kasner is referring to is an annotated bibliography of vibroacoustic studies compiled by the National Parks Service (NPS) on the effects of vibration on cultural and natural resources in various settings. The document includes an "Overall Summary of References" with general guidance on the scope of NPS Resource Impact Assessments. The NPS concludes the summary by noting that "because groundborne vibration can vary greatly with the ground material and the degree of soil compaction, site-specific assessment of ground paths can also be very important."

After reviewing the Annotated Bibliography, and the particular study cited by Ms. Trujillo-Kasner, it became apparent that Ms. Trujillo-Kasner is misstating the findings and recommendations of the report. The specific study that Ms. Trujillo-Kasner cites (Citation #11) is titled "A Vibration Study of the Archaeological Ruins, Hovenweep National Monument, Utah-Colorado", and is authored by King and Algermissen (1987). These ruins pre-date the construction of the Trujillo Adobe by several hundred years, as most of the structures at Hovenweep were built between A.D. (Hovenweep, 1200 and 1300 National Monument, National Park Service's website Ihttps://www.nps.gov/hove/learn/historyculture/index.htm). It is important to note that this study is site-specific and applies only to the Hovenweep structures. The report notes that, if "assuming the National Park Service will not permit the Hovenweep National Monument ruins to be subjected to larger amplitude of induced ground motions than they do at the Chaco Culture National Historic Park, the suggested maximum induced-vibration level is 2.0 mm/sec (0.08 in/sec) measured on the structure itself." Then, based on site-specific conditions and vibration measurements, the authors concluded that normal traffic and heavy traffic on the nearby roadway be kept at least 30 meters (98.42 feet) and 65 meters (213.25 feet) away from these particular structures on this particular site at Hovenweep.

The King/Algermissen study only makes recommendations for vibration levels and roadway distances specific to the Hovenweep structures themselves. This singular site-specific study does not constitute a guideline that is applicable to all ancient ruins and monuments in all settings, and it would be inappropriate to arbitrarily apply this standard to

Response to Sharon Trujillo-Kasner Email City of Riverside, Center Street Commerce Center November 8, 2018

the Trujillo Adobe. Other studies in the Annotated Bibliography make site-specific recommendations; however, these recommendations are made as a result of taking field measurements and identifying the distance that vibration travels given site-specific conditions and structures/features.

It should also be noted that several of the studies in the Annotated Bibliography provided by Ms. Trujillo-Kasner reaffirm and rely on the 2.0 mm/sec (0.08 in/sec) upper limit of vibration for which ancient ruins and monuments should be subjected. According to Whiffen and Leonard (Citation #2, 1971), "the recommended upper level of vibration (peak particle velocity in vertical direction) to which ruins and ancient monuments should be subject is 2.0 mm/sec (0.08 in/sec)." According to King (Citation #8, 1985), "a 2.0 mm/sec (0.08 in/sec) particle velocity is recommended as the upper limit for induced motions in the structures resulting from industrial blasting, road building, and vehicular traffic." King et al (Citation 13, 1988), King concludes that "the maximum velocity particle motion level of 2 mm/sec (0.08 in/sec)...accepted at the Chaco Culture National Historic Park is recommended for structures at White Sands National Monument. This vibration level is recommended only for historic, irreplaceable adobe masonry structures or those structures that may irreplaceable mud-adobe artifacts within." According to King et al. (Citation #16, 1991), "a maximum particle velocity vibration level of 2 mm/sec (0.08 in/sec)...established at Hovenweep, Chaco Culture National Historic Park, and Mesa Verde National Park...affords a safe upper level of induced motion without overly restricting normal cultural and industrial activities." King et al. (Citation #17, 1991) conclude that drilling operations could be accomplished at approximately 100 meters (328 feet) without inducing motions above 2 mm/sec (0.08 in/sec) peak particle velocity limit." According to Hanson and King et al. (Citation #18, 1991), maximum ground motion velocity criteria of 2 mm/sec (0.08 in/sec), 2.5 mm/sec (0.1 in/sec), and 2 mm/sec (0.08 in/sec) are cited as adopted by various governments for historic buildings and sites." King and Carver (Citation #20, 1992) conclude that a peak particle velocity limit of 2 mm/sec (0.08 in/sec) is recommended for traffic induced vibrations at Mesa Verde National Park. Similar reliance on the 2mm/sec (0.08 in/sec) threshold for ancient ruins and monuments is found in Citation #23, Citation #25, Citation #27, Citation #28, Citation #29, Citation #30, Citation #31, Citation #32, Citation #34, Citation #36, Citation #38, Citation #39, Citation #40, citation #41, Citation #45, Citation #48, Citation #49, Citation #50, Citation #54, and Citation #55.

The overall conclusion of the Annotated Bibliography is that site-specific analysis is important to establishing minimum distances between sensitive receivers and vibration-generating devices, equipment, or vehicles. If site-specific vibration is shown to exceed the accepted threshold for ancient ruins or monuments of 2.0 mm/sec (0.08 in/sec) at the Adobe, then it would be appropriate to establish minimum distances. In line with this, field measurements were recently conducted at the Trujillo Adobe in order to determine vibration levels from trucks. On behalf of Transition Properties, GEOVision performed on-site field measurements at the Adobe on October 29, 2018 from 8:53 a.m. to 10:55 p.m. The GEOVision report has been made available to the City. During the two hour survey the **highest vibration measured at the base of the Trujillo Adobe was 0.007 in/sec**. None of the measured vibrations had peak particle velocity exceeding the accepted threshold of 2.0 mm/sec (0.08 in/sec) for ancient ruins and monuments. Therefore, all vehicular traffic along Center Street is located a sufficient distance from the Adobe as to not damage the structure.

From: chebert968@aol.com [mailto:chebert968@aol.com]

Sent: Monday, November 26, 2018 11:08 AM

To: Adams, Steven <SAdams@riversideca.gov>; skasner@sbcglobal.net; Melendrez, Andy <ASMelendrez@riversideca.gov>; Zelinka, Al <azelinka@riversideca.gov>; MacArthur, Chris <CMacArthur@riversideca.gov>; Conder, Chuck <CConder@riversideca.gov>; Nicol, Colleen <CNicol@riversideca.gov>; Perry, Jim <<u>JPerry@riversideca.gov</u>>; Anderson, Lynn <<u>LAnderson@riversideca.gov</u>>; Gardner, Mike <MGardner@riversideca.gov>; Soubirous, Mike <msoubirous@riversideca.gov>; Bailey, Rusty <RBailey@riversideca.gov>; Guzman, Rafael <RGuzman@riversideca.gov>; k.a.renfro7@gmail.com; christophersutton.law@gmail.com; nancy.melendez@icloud.com; darleneelliot@gmail.com; mvincentfinney@gmail.com; epolcene@juno.com; ponnech@att.net; john.krick@alvordschools.org; pjdnw@yahoo.com **Cc:** suzanne.armas@yahoo.com; holymora@aol.com; rontgrove@yahoo.com; irenelo92501@yahoo.com; lennytrujillo51@aol.com; jfarrand63@sbcglobal.net; normpena@hotmail.com; gob1@earthlink.net; richardrubio@rivcoda.org; form1@pacbell.net; noloviv@sbcglobal.net; jftrujillo@aol.com; rebelgrace41@gmail.com; eatruj@aol.com; datruji@sbcglobal.net; sue.estrada@yahoo.com; victoriamaepena@gmail.com; vivianfeighner@gmail.com

Subject: Re: [External] AQMD and Warehouse Planning Case P14-1033 & P14-1034

Mr. Adams, please log into the official AQMD website. They are seriously tracking down on warehouses because they are a major source although indirect of air pollution in communities. Being a council member comes with tremendous responsibilities. The health and well being of the citizens of North Riverside for generatiuons to come depend on the decisions that you and our other council members make in regards to the proposed warehouse project. Warehouses do not belong in or adjacent to residential neighborhoods. The particles from diesel exhaust spewed into the air are easily inhaled. These deposit themsellves deep into the brain, lungs, and bloodstream and cause medical issues such as asthma, bronchitis, and cancers such as liver and bladder cancers. Deisel truck particulates are carcinogenic. Please as a minimum consideration support a full EIR of the area. As Sharon mentioned the citizens of the Northside do not want this warehouse!

-----Original Message-----

From: Adams, Steven <SAdams@riversideca.gov>

To: Sharon <skasner@sbcglobal.net>; Melendrez, Andy <<u>ASMelendrez@riversideca.gov</u>>; Zelinka, Al <azelinka@riversideca.gov>; MacArthur, Chris <CMacArthur@riversideca.gov>; Conder, Chuck <CConder@riversideca.gov>; Nicol, Colleen <CNicol@riversideca.gov>; Perry, Jim <JPerry@riversideca.gov>; Anderson, Lynn <LAnderson@riversideca.gov>; Gardner, Mike <MGardner@riversideca.gov>; Soubirous, Mike <msoubirous@riversideca.gov>; Bailey, Rusty <RBailey@riversideca.gov>; Guzman, Rafael <RGuzman@riversideca.gov>; Karen Renfro <k.a.renfro7@gmail.com>; Christopher Sutton <christophersutton.law@gmail.com>; Nancy Melendez <nancy.melendez@icloud.com>; Darlene Elliot <darleneelliot@gmail.com>; Malia Vincent-Finney <mvincentfinney@gmail.com>; Erin Snyder <epolcene@juno.com>; Ponnech <ponnech@att.net>; John Krick <john.krick@alvordschools.org>; Wohlgemuth Family <pjdnw@yahoo.com>; Chris Hebert <chebert968@aol.com> Cc: suzanne. armas <suzanne.armas@yahoo.com>; Helen Mora <holymora@aol.com>; Ronald Trujillo <rontgrove@yahoo.com>; Irene Lozano <irenelo92501@yahoo.com>; Lenny Trujillo <lennytrujillo51@aol.com>; Pat and Jay Farrand <ifarrand63@sbcglobal.net>; Norman Pena <normpena@hotmail.com>; Heidi Laird <gob1@earthlink.net>; Richard Rubio <richardrubio@rivcoda.org>; Ralph and Helen Linares <form1@pacbell.net>; John Gonzalez <noloviv@sbcglobal.net>; Joe Trujillo <jftrujillo@aol.com>; Grace Trujillo <rebelgrace41@gmail.com>; Ernie and Grace Trujillo <<u>eatruj@aol.com</u>>; Joe Trujillo <<u>iftrujillo@aol.com</u>>; David Trujillo <datruji@sbcglobal.net>; Bob & Sue Estrada <sue.estrada@yahoo.com>; Art and Vicky Pena <victoriamaepena@gmail.com>; Vivian and Ed Feighner <vivianfeighner@gmail.com>

Sent: Mon, Nov 26, 2018 9:13 am

Subject: Re: [External] AQMD and Warehouse Planning Case P14-1033 & P14-1034

This appears to be a not for profit scam like "non-specific source pollution" just to make money!

Steve Adams

On Mon, Nov 26, 2018 at 12:11 AM -0800, "Sharon" <<u>skasner@sbcglobal.net</u>> wrote:

City Council members and Staff,

It is very apparent, the AQMD is aware of the air pollution caused by warehouses and views this as a serious topic.

Again this is another point the City Council needs to consider and to require a full EIR before the Northside Warehouse project moves forward.

I would like to bring to your attention a current project the AQMD has been working on entitled:

Warehouses Distribution Centers Indirect Source Rule and Other Facility-Based Measures

The Board of SCAQMD began the project in March 2018. In May 2018, at the Board's direction, the staff was instructed to pursue development of both voluntary and regulatory strategies on a new indirect source rule with multiple compliance options.

Specifically targeted are warehousing facilities and the pollution associated with the trucks coming to and going from the warehouses, the on-site idling trucks and the refrigerated trucks which run 24 hours a day.

The first attachment, isr-hugo.pdf explains Indirect Sources as

Any facility, building, structure, or installation, or a combination thereof, which generates or attracts mobile source activity that results in emissions of any pollutant (or precursor) for which there is a State Ambient Air Quality Standard

This 6-page report gives specific information on the type of indirect sources involved in the AQMD's project.

The second attachment is the AQMD's summary of their intent of the project. The results are far-reaching for any new development. These could include CEQA Air Quality Mitigation Fund, Zero/Near-Zero Emission, monitoring of NOx air quality (monitoring devices applied to the building itself), Reefer plug-in with consideration of solar provided power source, and the fee collections from warehouses which could fund clean equipment.

Warehouses are covered on pages 4 to 7, 13 to 25. It is possible fees could run from \$1 to \$3 per square foot (page 21).

http://www.aqmd.gov/docs/default-source/planning/fbmsm-docs/warehouse-wg_8-1-18final.pdf The people of Riverside, the residents, your constituents, **do not want this warehouse** in the Northside. It is not the right project for this location. You need to require a full EIR before bringing this matter back to the City Council for consideration.

Sharon Trujillo-Kasner

Warehouse Distribution Centers Indirect Source Rule and Other Facility-Based Measures



\mathcal{D}	Working Group Meeting August 1, 2018
South Coast	August 1, 2018

Agenda

- Background & Upcoming Process
- Economic Impact Study of Warehouse ISR Request for Proposals (RFP)
- Initial Discussions:
 - Fleet Certification Program
 - ➢ CEQA Mitigation Fund
- Other Activities
- ➢Next Steps

FBMSM

Background Indirect Source Rule and Other Facility-Based Measures

- SCAQMD staff recommendations to Board (March 2018)*
 - Develop voluntary measures and a new indirect source rule with multiple compliance options
- ► Board direction (May 2018)
 - Staff should pursue development of both voluntary and regulatory strategies
 - Additional economic analysis
 - Status updates to the Board every 3-6 months

* www.aqmd.gov/docs/default-source/Agendas/Governing-Board/2018/2018-mar2-032.pdf

L

Board Approved Warehouse Strategies

Potential Voluntary Measures

- CEQA Air Quality Mitigation Fund for new projects
- Warehouse Guidance Document (with CARB)
- Explore Green Delivery options (e.g., opt-in fee paid by consumers to fund cleaner fleets)

Potential Regulatory Measures

> ISR Compliance options:

- ➢ On-Site Measures
 - Zero/Near-Zero Emission On-site equipment
 - EV/alt. fueling infrastructure
 - Solar panels/electrical storage
- Voluntary Fleet
 Certification +
 Facility Requirement
- ➤ Mitigation fee
- > Others?

Analyses and Reporting

- Rulemaking Analyses
 - Anticipated Emission Reductions
 - Cost of Compliance
 - Economic Impact Study
 + 3rd party review
 - Impact of ISR on Industrial Real Estate Market
 - Technological Availability

Upcoming Process

- Rulemaking Process
 - ➢ Site Visits
 - Warehouse/Trucking industry business model research
 - Community impact research
 - Working Groups
 - Economic Impact Studies
 - ➤ CEQA
 - Board
- Voluntary Strategies Process
 - > Varies by strategy, all will include public process

RFP for Warehouse ISR Impacts Study





- Assist staff with studying cost and economic impacts of a potential warehouse ISR
- Estimate range of potential costs to industry based on hypothetical scenarios that can inform rulemaking
 - Staff can develop scenario costs based on technology implementation/timing, study will evaluate how costs impact industry
- Seek Board approval for September release of the RFP (reviewed by July Mobile Source Cmte.)
- Allow for possibility of multiple contractors working on separate tasks to match their expertise

Initial Compliance Option Concepts for Warehouse ISR



Clean Fleets Requirement

- Fleets voluntarily certify if they are cleaner than CARB Truck & Bus Reg.
- Warehouses must ensure that truck fleets visiting a warehouse on average are cleaner than CARB Truck & Bus Reg.



On/Near-Site Measures

- Obtain or facilitate on-site or near-site NOx emission reductions
- Reefer plug-in, fueling/charging infrastructure, solar, etc.



Mitigation Fee

- Fee collected from warehouse if other compliance options not chosen by facility
- Collected fees would fund clean equipment



Others

7

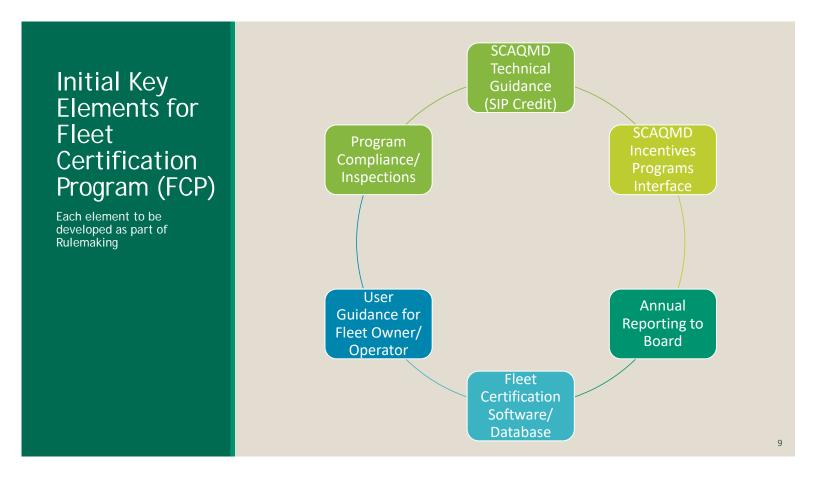
Fleet Certification Program (FCP) Coupled with ISR

Fleet Owners/Operators

- Registering fleets in this program is *Voluntary*
- Fleet certification would be a standalone program
 - Integrated with ISR and incentive programs
- Fleets registered in this program would be certified that their fleet is on average XX% cleaner than required by the Truck and Bus Regulation

Warehousing Facilities

- If facilities choose 'Clean Fleets' as the sole compliance option, they would be required to ensure that fleets are YY% cleaner than the Truck and Bus Regulation
 - Facilities could check fleets against available FCP-certified fleet database
- Fleets serving warehouses that are not certified under FCP are assumed to be compliant with the Truck and Bus Regulation for purposes of ISR



Initial Concepts for FCP Key Elements

Technical Guidance (SIP Credit)

- Methodology for emissions reductions calculations
- Analysis showing "surplus, permanent, verifiable, and quantifiable" emissions reductions
- Guideline & requirements
- Administrative procedure
- Inspection and monitoring
- Tracking and record keeping

District Incentives Programs Interface

- Consolidate FCP and internal incentive programs data
 - Addresses SIP Credit and double counting
- Can potentially direct users to available incentive programs

Annual Reporting to Board

- Annual report from staff highlighting:
- Achieved emissions reductions
- Assessment of functionality of FCP Program
- Compliance report
- Statistics, etc.
- Revisit FCP Technical SIP Credit Guidance, and provide recommendations and improvements as needed

Initial Concepts for FCP Key Elements -Continued

Fleet Certification Software/Database

- Receive and store fleet information
- Process/approve FCP applications
- Build database including fleet information such as:
- Fleet population and makeup
- Fleet activity
- Portals for fleets, warehouse operators, freight forwarders, etc.

User Guidance and Support for Fleet Owner/Operator

- Guidance for FCP users to participate in the program
- Website for FCP
- Periodic training webinars
- Tutorials
- Hot-line or help desk to:
- Answer user questions and trouble shoot
- Receive public comments

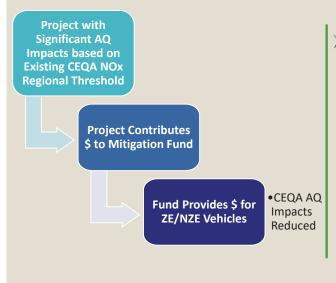
Program Compliance/Inspections

- Assigned staff to perform FCP inspections/audits
- Procedures for program compliance

Topics for Group Discussion

- >Are there existing public or private programs that can be utilized/leveraged for this fleet certification program?
- What kind of information potentially collected in a FCP might be considered confidential?
- What are the best ways to reach out to fleets when implementing a FCP?
- >What would inhibit the use of an FCP by a fleet?

CEQA Air Quality Mitigation Fund for Warehouses - Concept

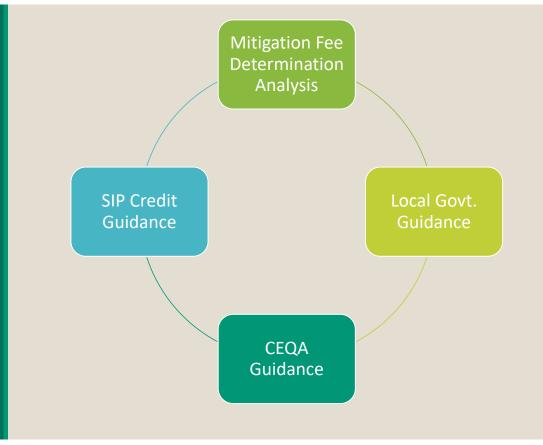


- Primary goal is to reduce a warehouse project's operational NOx emissions by investing in surplus NOx emission reductions from mobile sources
 - Program can potentially be expanded in the future to cover any land use project, and also construction emissions
 - Potentially will be pursued together with New/Re-Development Facility Based Measure
 - Potentially creditable towards ISR

- > Local agencies could have a role in program administration
- > Fees collected could be used for multiple types of projects
 - Regional NOx reduction projects
 - Likely SIP creditable
 - Other local government air quality projects
 - Some project potentially SIP creditable (e.g., lower emission vehicles)
 - Some projects potentially provide air quality benefit but may not be SIP creditable (e.g., charging infrastructure, exposure reduction projects, etc.)
 - Guidance documents needed
 - Compliance mechanisms will need to be developed (e.g., MOU, rule, etc.)

Initial Key Elements for Warehouse CEQA Air Quality Mitigation Fund

- Public process for developing program will include focused subgroup of Warehouse Working Group
 - August 23, 2018
 1:30 3:30 pm (tentative)



Mitigation Fee Comparisons

	Mandatory	Determination of Fee Level	Mitigation Location	Administration	Implement Date	Fee Level
SJVAPCD VERA	No	Cost-Effectiveness Study	Anywhere in the air district	Air District	2005	\$93,500/ton (one-time) (~ \$1.77/sf for a warehouse)*
WRCOG TUMF	Yes	Nexus Study	Identified infrastructure in the COG	COG/JPA	2003	~ \$0.81/sf (warehouse) (one-time)
Western Riverside RCA MSHCP	Yes	Nexus Study	Elsewhere in Western Riv. Co.	Commission/ JPA	~2004	\$0.16/sf (total land) (one-time)
WLC Settlement Agreement	Yes	Litigation Negotiation	SCAQMD	Air District	2016+	\$0.64/sf (warehouse) (one-time)
RCTC Study (Draft)	Potentially	Nexus Study	Riverside County	RCTC	?	\$1.28/sf (warehouse) (one-time)
*Draft SCAQMD staff calculation – San Joaquin Valley APCD does not have a warehouse-specific fee rate						

10

15

Mitigation Fee Example: SJVAPCD Programs: ISR + CEQA Mitigation

Rule 9510 (ISR) requires reduction of construction and operational emissions beyond baseline calculation

 Compliance through project design features (on-site measures) or off-site fees

Project Phase	NOx	PM10
Construction	20%	45%
Operation	33%	50%

Voluntary Emission Reduction Agreement (VERA) program

- ~\$58 million collected from ISR + VERA (Mar '06 - Jun '17)
- Contractual agreement provides \$\$ for reducing a project's CEQA AQ impacts to less than significance levels, or preferably "net zero"
 Limits project exposure to legal challenge
- Can be credited toward ISR compliance
- Off-site fees & VERA funds are used for emission reductions anywhere in the SJVAPCD via existing incentive programs

Mitigation Fee Examples: Key Components from Other Programs

- WRCOG Transportation Uniform Mitigation Fee
 - Local jurisdictions adopt ordinance authorizing participation
 - Administered by Western Riverside COG JPA
- World Logistics Center
 - SCAQMD Board has flexibility to spend funds from CEQA settlement
- Western Riverside <u>Multiple Species Habitat Conservation Plan</u>
 - > Local program includes explicit interaction with state and federal entities

Potential Mitigation Fund Concepts

> Two potential concepts considered

- > CEQA project threshold approach
- > Regional, nexus study approach

Staff seeking input on these concepts or other potential approaches

Warehouse CEQA Air Quality Mitigation Fund Fee Determination - CEQA Project Threshold Approach

- Determine the operational NOx emissions from a "typical" 1M sf warehouse project with CalEEMod software
- Use Carl Moyer guidance to determine emissions benefit from replacing trucks
 - Ten year-old heavy-heavy duty diesel truck replaced with a near-zero emissions truck (0.02 g/hp-hr)
 - ➢ 40,000 mile per year per truck
 - Assume \$100,000/truck incentive
 - Assume 7-year truck replacement project life (and emissions benefit)
 - Emissions benefit declines through time due to CARB's Truck and Bus Rule

Determine potential one-time mitigation fee every calendar year

Warehouse CEQA Air Quality Mitigation Fund CEQA Project Threshold Approach - Considerations

- Fee changes through time due to Truck and Bus Rule
 Initial estimate ~\$1-\$3 per sq. ft. depending on the year
- Different warehouse sizes results in different fee rates per square foot
 - Under CEQA, mitigation only must be considered if CEQA threshold is exceeded (e.g., 55 lbs NOx/day)
 - > Example:



Fee must be considered as a mitigation measure for NOx emissions > 55 *lbs/day*





Mitigation fee wouldn't need to be considered

21

Warehouse CEQA Air Quality Mitigation Fund Fee Determination - Regional Nexus Study Approach

> Develop a flat, uniform fee through a nexus study

- Based on increased NOx emissions projected from all new warehousing development in the SCAQMD region or a specific jurisdiction
- > Set target based on projected regional emissions growth
 - > Emission reduction target doesn't need to correspond to a project's CEQA significance
 - Could be tied to the "fair share" of emission reductions from growth of the warehousing sector
 - > "Fair share" approach to be explored with Working Group in the future
 - > Constant mitigation rate for all sizes of warehousing projects based on emissions

Warehouse CEQA Air Quality Mitigation Fund Regional Nexus Study Approach - Considerations

- Nexus approach requires all projects to participate possible through a local ordinance
 - > Projects with less than significant emissions would still be subject to fee
- >Fee could be tailored to each jurisdiction
- 'Nexus' may not continue to apply at a regional level if program is strictly voluntary for a project

Topics for Group Discussion

- What do local governments need if they are going to participate in this program?
- Spending priorities regional vs. local, emissions reduction projects vs. other air quality projects
- Is a less than significant regional AQ impact an appropriate motivation to take advantage of this program? Are there other motivations that should be considered?

Next Steps

- SCAQMD staff site visits
- Continue Working Group meetings
 - > CEQA Air Quality Mitigation Fund Subgroup August 23
 - Full Warehouse Working Group September XX
- RFP for Economic Impact Study of Warehouse ISR
 Governing Board September 7, 2018
- Warehouse Facility Based Measures Status Update
 Governing Board November 2, 2018

SCAQMD Staff Contacts

Warehouses & Rail Yards - Ian MacMillan (909) 396-3244 <u>imacmillan@aqmd.gov</u>

- Elaine Shen (909) 396-2715 <u>eshen@aqmd.gov</u>
- Maryam Hajbabaei (909) 396-2341 <u>mhajbabaei@aqmd.gov</u>
- Michael Laybourn (909) 396-3066 <u>mlaybourn@aqmd.gov</u>

<u>Ports & Airports</u> - Zorik Pirveysian (909) 396-2431 <u>zpirveysian@aqmd.gov</u>
 <u>New/Redevelopment</u> - Jillian Wong (909) 396-3176 <u>jwong1@aqmd.gov</u>

From: Sharon [mailto:skasner@sbcglobal.net]

Sent: Monday, November 26, 2018 11:06 AM

To: Adams, Steven <SAdams@riversideca.gov>; Melendrez, Andy <ASMelendrez@riversideca.gov>; Zelinka, Al <azelinka@riversideca.gov>; MacArthur, Chris <CMacArthur@riversideca.gov>; Conder, Chuck <<u>CConder@riversideca.gov</u>>; Nicol, Colleen <<u>CNicol@riversideca.gov</u>>; Perry, Jim <JPerry@riversideca.gov>; Anderson, Lynn <LAnderson@riversideca.gov>; Gardner, Mike <MGardner@riversideca.gov>; Soubirous, Mike <msoubirous@riversideca.gov>; Bailey, Rusty <RBailey@riversideca.gov>; Guzman, Rafael <RGuzman@riversideca.gov>; Karen Renfro <k.a.renfro7@gmail.com>; Christopher Sutton <christophersutton.law@gmail.com>; Nancy Melendez <nancy.melendez@icloud.com>; Darlene Elliot <darleneelliot@gmail.com>; Malia Vincent-Finney <mvincentfinney@gmail.com>; Erin Snyder <epolcene@juno.com>; Ponnech <ponnech@att.net>; John Krick <john.krick@alvordschools.org>; Wohlgemuth Family <pjdnw@yahoo.com>; Chris Hebert <chebert968@aol.com> Cc: suzanne. armas <<u>suzanne.armas@yahoo.com>;</u> Helen Mora <holymora@aol.com>; Ronald Trujillo <rontgrove@yahoo.com>; Irene Lozano <irenelo92501@yahoo.com>; Lenny Trujillo <lennytrujillo51@aol.com>; Pat and Jay Farrand <jfarrand63@sbcglobal.net>; Norman Pena <normpena@hotmail.com>; Heidi Laird <gob1@earthlink.net>; Richard Rubio <richardrubio@rivcoda.org>; Ralph and Helen Linares <form1@pacbell.net>; John Gonzalez <noloviv@sbcglobal.net>; Joe Trujillo <jftrujillo@aol.com>; Grace Trujillo <rebelgrace41@gmail.com>; Ernie and Grace Trujillo <eatruj@aol.com>; David Trujillo <datruji@sbcglobal.net>; Bob & Sue Estrada <sue.estrada@yahoo.com>; Art and Vicky Pena <victoriamaepena@gmail.com>; Vivian and Ed Feighner <vivianfeighner@gmail.com> Subject: Re: [External] AQMD and Warehouse Planning Case P14-1033 & P14-1034

City Council member and staff,

Please do not confuse the appearance of the Colton warehouse moving forward with an option to say "oh well" and approve the Northside Warehouse proposal because it may not come to fruition after all.

The Colton warehouse will need to comply with the AQMD's requirements. City limits do not affect their jurisdiction! The AQMD requirements could be a point of contention with their developer as well.

Sharon Trujillo-Kasner

From: "Adams, Steven" <<u>SAdams@riversideca.gov</u>>

To: Sharon <skasner@sbcglobal.net>; "Melendrez, Andy" <ASMelendrez@riversideca.gov>; "Zelinka, Al" <azelinka@riversideca.gov>; "MacArthur, Chris" <CMacArthur@riversideca.gov>; "Conder, Chuck" <<u>CConder@riversideca.gov</u>>; "Nicol, Colleen" <<u>CNicol@riversideca.gov</u>>; "Perry, Jim" <JPerry@riversideca.gov>; "Anderson, Lynn" <LAnderson@riversideca.gov>; "Gardner, Mike" <<u>MGardner@riversideca.gov</u>>; "Soubirous, Mike" <<u>msoubirous@riversideca.gov</u>>; "Bailey, Rusty" <RBailey@riversideca.gov>; "Guzman, Rafael" <RGuzman@riversideca.gov>; Karen Renfro <k.a.renfro7@gmail.com>; Christopher Sutton <christophersutton.law@gmail.com>; Nancy Melendez <nancy.melendez@icloud.com>; Darlene Elliot <darleneelliot@gmail.com>; Malia Vincent-Finney <mvincentfinney@gmail.com>; Erin Snyder <epolcene@juno.com>; Ponnech <ponnech@att.net>; John Krick <john.krick@alvordschools.org>; Wohlgemuth Family <pjdnw@yahoo.com>; Chris Hebert <chebert968@aol.com> Cc: suzanne. armas <suzanne.armas@yahoo.com>; Helen Mora <holymora@aol.com>; Ronald Trujillo <rontgrove@yahoo.com>; Irene Lozano <irenelo92501@yahoo.com>; Lenny Trujillo <lennytrujillo51@aol.com>; Pat and Jay Farrand <jfarrand63@sbcglobal.net>; Norman Pena <<u>normpena@hotmail.com</u>>; Heidi Laird <<u>gob1@earthlink.net</u>>; Richard Rubio <<u>richardrubio@rivcoda.org</u>>; Ralph and Helen Linares <form1@pacbell.net>; John Gonzalez <noloviv@sbcglobal.net>; Joe Trujillo

<<u>jftrujillo@aol.com</u>>; Grace Trujillo <<u>rebelgrace41@gmail.com</u>>; Ernie and Grace Trujillo <<u>eatruj@aol.com</u>>; Joe Trujillo <<u>jftrujillo@aol.com</u>>; David Trujillo <<u>datruji@sbcglobal.net</u>>; Bob & Sue Estrada <<u>sue.estrada@yahoo.com</u>>; Art and Vicky Pena <<u>victoriamaepena@gmail.com</u>>; Vivian and Ed Feighner <<u>vivianfeighner@gmail.com</u>> Sent: Monday, November 26, 2018 9:13 AM Subject: Re: [External] AQMD and Warehouse Planning Case P14-1033 & P14-1034

This appears to be a not for profit scam like "non-specific source pollution" just to make money!

Steve Adams Council Member, Ward 7 City of Riverside

On Mon, Nov 26, 2018 at 12:11 AM -0800, "Sharon" <<u>skasner@sbcglobal.net</u>> wrote:

City Council members and Staff,

It is very apparent, the AQMD is aware of the air pollution caused by warehouses and views this as a serious topic.

Again this is another point the City Council needs to consider and to require a full EIR before the Northside Warehouse project moves forward.

I would like to bring to your attention a current project the AQMD has been working on entitled:

Warehouses Distribution Centers Indirect Source Rule and Other Facility-Based Measures

The Board of SCAQMD began the project in March 2018. In May 2018, at the Board's direction, the staff was instructed to pursue development of both voluntary and regulatory strategies on a new indirect source rule with multiple compliance options.

Specifically targeted are warehousing facilities and the pollution associated with the trucks coming to and going from the warehouses, the on-site idling trucks and the refrigerated trucks which run 24 hours a day.

The first attachment, isr-hugo.pdf explains Indirect Sources as

Any facility, building, structure, or installation, or a combination thereof, which generates or attracts mobile source activity that results in emissions of any pollutant (or precursor) for which there is a State Ambient Air Quality Standard

This 6-page report gives specific information on the type of indirect sources involved in the AQMD's project.

The second attachment is the AQMD's summary of their intent of the project. The results are far-reaching for any new development. These could include CEQA Air Quality Mitigation Fund, Zero/Near-Zero Emission, monitoring of NOx air quality (monitoring devices applied to the building itself), Reefer plug-in with consideration of

solar provided power source, and the fee collections from warehouses which could fund clean equipment.

Warehouses are covered on pages 4 to 7, 13 to 25. It is possible fees could run from \$1 to \$3 per square foot (page 21).

http://www.aqmd.gov/docs/default-source/planning/fbmsm-docs/warehouse-wg_8-1-18final.pdf

The people of Riverside, the residents, your constituents, **do not want this warehouse** in the Northside. It is not the right project for this location. You need to require a full EIR before bringing this matter back to the City Council for consideration.

Sharon Trujillo-Kasner