

-----33 - 2390 Primary

HRI#

Trinom@A-RIV-11736

Page 15 of 20

*Resource Name or # (assigned by recorder) APN 136-220-016, Riverside, Riverside County, CA *Date March 4, 2014 Recorded by: Jeanette A. McKenna, McKenna et al., Whittier, CA

Update X Continuation





33 - 23 90 Primary #

HRI#


Trinomial CA-RIV-11736

Page 16 of 20

Recorded by: Jeanette A. McKenna, McKenna et al., Whittier, CA

*Resource Name or # (assigned by recorder) APN 136-220-016, Riverside, Riverside County, CA *Date March 4, 2014

Update X Continuation



DPR 523L (1/13)

* Required Information



33-23901 Primary

HRI#

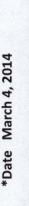
Trinomial CA-RIV-11736


Page 17 of 20


Recorded by: Jeanette A. McKenna, McKenna et al., Whittier, CA

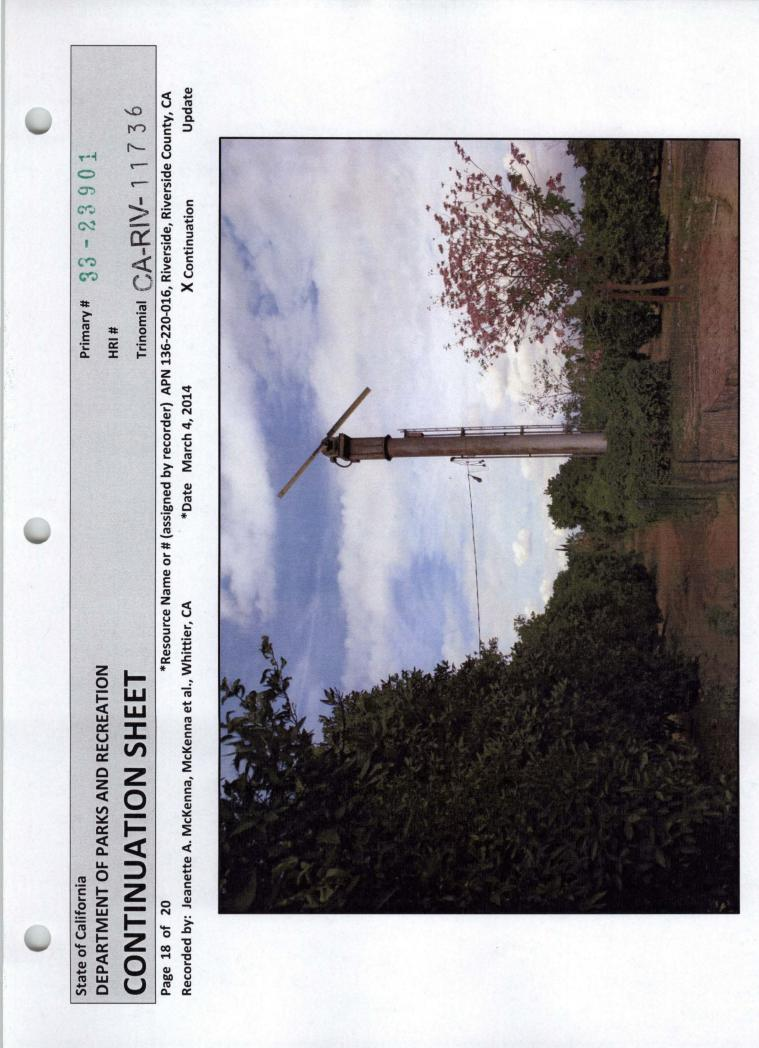
*Resource Name or # (assigned by recorder) APN 136-220-016, Riverside, Riverside County, CA *Date March 4, 2014

Update X Continuation










DPR 523L (1/13)

* Required Information



HRI#


Trinomial CA-RIV-11736

Page 19 of 20

*Resource Name or # (assigned by recorder) APN 136-220-016, Riverside, Riverside County, CA Recorded by: Jeanette A. McKenna, McKenna et al., Whittier, CA

*Date March 4, 2014

Update X Continuation





DPR 523L (1/13)

* Required Information

State of CaliforniaThe Resources Agency		Primary #	33-023	901 (Update)	
DEPARTMENT OF PARKS AND RECREATION	HRI #				
CONTINUATION SHEET		Trinomial	CA-RIV	-11736H (Updat	e)
Page 1 of 2 Reso	urce na	me or # (Assigned by rec	order)		
Recorded by Hunter O'Donnell	Date	March 13, 2024		Continuation	√ Update
Form Prepared by Hunter O' Donnell	Date	March 25, 2024			
Affiliation: CRM TECH, Colton		Pro	oject No:	CRM TECH 4101	

Site 33-023901 was revisited during an intensive-level field survey on March 13, 2024, and was found to be largely in the same condition as originally recorded in 2014, although the orange grove and its trees appeared to show signs of neglect, while the modern features in the eastern portion of the site, such as the driveway and the sheds, had fallen into disrepair.

A notable discrepancy from the 2014 site record is the location of the master valve bearing the "SNOW MFG. CO., LA CAL" steel gate stamp. The site record indicates that it was found along Victoria Avenue, but the master valve encountered during the survey, which bears the same steel gate stamp and matches photographs in the 2014 documentation, is located in the eastern corner of the property, 110 feet southeast of the end of Millsweet Place and 630 feet southeast of Victoria Avenue. It is possible that a second master valve was once located along Victoria Avenue but has since been removed, but it seems unlikely.

The 2014 study found no evidence of any residential use of the property from historical maps or census data. Early aerial photographs of the property, however, demonstrate that what appear to have been a residence and an ancillary building were located near the western corner of the property in 1931 and 1938, although both were removed prior to 1948. No evidence of the buildings could be found at that location during the field survey.

Report Citation:

Daniel Ballester 2024 Update to Cultural Resources Survey: Tentative Tract Map No. 37764, Assessor's Parcel No. 136-220-016, City of Riverside, Riverside County, California State of California--The Resources Agency DEPARTMENT OF PARKS AND RECREATION CONTINUATION SHEET Primary # 33-023901 (Update) HRI #

Trinomial CA-RIV-11736H (Update)

Page 2 of 2

Resource name or # (Assigned by recorder)



State of California--The Resources Agency DEPARTMENT OF PARKS AND RECREATION PRIMARY RECORD

Р	rın	nai	·у
н	RI	#	

Trinomial

Reviewer

NRHP Status Code

#

Other Listings	
Review Code	

6Z

Page 1 of 2

*Resource Name or # (Assigned by recorder) CRM TECH 4101-1

*a. County Riverside

Date

Date 1967; photorevised 1980

P1.		her Identifier:	
*P2.	Loc	cation: \sqrt{Not} for Publication Unrestricted *a. Count	ty Riversi
	and	d (P2b and P2c or P2d. Attach a Location Map as necessary.)	
	*b.	. USGS 7.5' Quad Riverside West, Calif. Date 19	967; photo:
		T2S; R6W; S.B. B.M. (El Sobrante de San Jacinto la	ind grant)
	c.	Address N/A City Riverside	Zip 925

Zip 92503 d. UTM: (Give more than one for large and/or linear resources) Zone 11; 482,135 mE/ 3,830,007 mN **UTM Derivation:** USGS Quad GPS (NAD 83)

Other Locational Data: (e.g., parcel #, directions to resource, etc., as appropriate) APN 136-220-016; e. approximately 42 meters southeast of Millsweet Place and 95 meters southwest of Victoria Avenue; approximately 830 feet above mean sea level

- *P3a. Description: (Describe resource and its major elements. Include design, materials, condition, alterations, size, setting, and boundaries): This prehistoric isolate consists of a large portable granitic metate with two milling slicks. The metate measures 60.7 x 38.5 x 21.2 centimeters, with one slick measuring 30.8 x 15.9 centimeters and the other 21.6 x 15.4 centimeters. Both slicks exhibit a moderate amount of polish with the high points noticeably worn down. The location lies in an orange grove that has been under cultivation since at least 1902, in close proximity to a dirt road and a concrete irrigation head. Given the clear evidence of past disturbances to the ground nearby, the artifact is unlikely to be in situ. At some point a cement mix was splashed on the artifact, probably during construction of the irrigation line, resulting in more than 17 pieces of hardened concrete affixed to its surface, including within one of the slicks.
- *P3b. **Resource Attributes:** (List attributes and codes) AP16: Other (isolated groundstone artifact) Resources Present: District District District District District District *P4. \boxtimes Other (isolates, etc.)

		a.00,	0.0.)					
P5a.	Photograph	or	Drawing	(Photograph	required	for	buildings,	P5
	structures, an	d obi	ects.)					
and the second second second	A CONTRACTOR OF CALLERY	60.71			ABY	AN AN AN		
	state 1	112	A Trans	1997 ac	12 12/	to the state of th		
A Kell	No Enter		TO STOR				and a state of the	*P(
E Kel	The second second	6000			States &	1	a 1	
	A BEARING		and the party			What :	arta 1	
	NADA/	45					Te I.	*P
	e Berlin	Equal a		In Cat P				P
1			and a second				- Alton	
20				En state in and in		N.C.	1 11	
			Part in			500		
A TAX	VE	Story.	NAME OF A		金 学校		and the same	
	ST.			All Stars for	Section of the			*P
18 8 81/2			44		and the pipe	1	State of	
			121	Contraction of the second		徽示	21-1-1	
	Contraction and a		1 par	Control Parts	1 Alexandre			
	Constant in the		Alt	Contraction of the second	265 500	1995	Lest-	
No.				and the second			71	
E AL			10 million		- 235 100-	1		*P
	1			6	- Aller	The second is	and the second second	
12 11		11 CON	The part of the second		······································	SE-	Non and Street of Street o	*P
		111 11 11 11 11		NNNNNE COOLE	All an F	The	TO ALL	P
XAL2	Stand Sugar	200	177 C	1 × 1 × 10 × 14 5	12 39 1 1	SE	ROV S	
	177. 5	1.12		111. 2 may	Part M	A A	I PROFILE	

P5b. Description of Photo (view, date, accession number): March 13, 2024; view to the west P6. Date Constructed/Age and Sources: \Box Historic \boxtimes Prehistoric \Box Both P7. Owner and Address: Name(s) unknown, 19215 Wild Mustang Court, Apple Valley, CA 92307 P8. Recorded by (Name, affiliation, & address): Hunter O'Donnell, CRM TECH, 1016 East Cooley Drive, Suite A/B, Colton, CA 92324 P9. Date Recorded: March 13, 2024 P10. Survey Type (describe): Intensive-level survey for CEQA compliance Daniel Ballester (2024):

*P11. **Report Citation:** (Cite survey report and other sources, or enter "none.") Update to Cultural Resources Survey: Tentative Tract Map No. 37764, Assessor's Parcel No. 136-220-016, City of Riverside, Riverside County, California

□None ⊠Location Map □Sketch Map □Continuation Sheet □Building, Structure, and Object Record *Attachments: □Archaeological Record □District Record □Linear Resource Record ⊠Milling Station Record □Rock Art Record □Artifact Record □Photograph Record □Other (List):

State of CaliforniaThe Resources Agency
DEPARTMENT OF PARKS AND RECREATION
Ι ΟCATION ΜΑΡ

Primary # HRI#

Trinomial

Page 2 of 2

*Resource Name or # (Assigned by recorder) CRM TECH 4101-1

*Map Name: Riverside West and Lake Mathews, Calif. *Scale: 1:24,000

*Date of Map: 1967/1980

